#### MINUTES OF MEETING OF BOARD OF DIRECTORS APRIL 20, 2023

THE STATE OF TEXAS	§
COUNTY OF HARRIS	§
HARRIS COUNTY MUNICIPAL UTILITY DISTRICT NO. 132	Ş

The Board of Directors (the "Board") of Harris County Municipal Utility District No. 132 (the "District") met in regular session, open to the public, at the Atascocita Waste Water Treatment Plant, 5003 Atascocita Road, Humble, TX 77346, at 3:00 p.m. on April 20, 2023, whereupon the roll was called of the members of the Board, to-wit:

Tim Stine, President Don House, Vice President Gregg Mielke, Secretary Michael Whitaker, Assistant Secretary Joey Lopez, Assistant Secretary

All members of the Board were present, except Director Whitaker, thus constituting a quorum. Also attending all or parts of the meeting were Mr. Chris Feriante, Mr. Doug Vineyard and Mr. Alekson Shamshurin, visitors; Mr. Luis Guerrero of G&A Boring Direccional, LLC ("G&A"); Mr. Bob Thomas, Ms. Gianina Jasso and Mr. Drew Thomas of Thomas Safety Consulting, LLC, owner's representative for the District; Mr. Nick Bailey of BGE, Inc. ("BGE"), engineers for the District; Ms. Lina Loaiza of Bob Leared Interests, Tax Assessor and Collector for the District ("Bob Leared"); Ms. Karrie Kay of Myrtle Cruz, Inc. ("MCI"), bookkeepers for the District; Mr. Allen Jenkins and Mr. Fred Richardson of Inframark ("Inframark"), operator of the District's facilities; Mr. Seth Isgur of McGinnis Lochridge LLP, condemnation attorney for the District; and Ms. Kathleen Ellison and Ms. Jane Maher of Norton Rose Fulbright US LLP ("NRF"), attorneys for the District.

**Call to Order.** The President called the meeting to order in accordance with notice posted pursuant to law, copies of certificates of posting of which are attached hereto as *Exhibit A*, and the following business was transacted:

- 1. **Public Comments**. There were no public comments.
- 2. **Presentation on water treatment product**. The President recognized Mr. Feriante, who discussed a new water treatment product for water disinfection. He stated that he has provided information to BGE and Inframark, but they have not had enough time to review it. He reported that the treatment product decalcifies pipes, and the goal for the product is to achieve the same water quality in old pipes as in new pipes. He reported that the product manages to break up bacteria and that some potential benefits include cleaner water, healthier residents, more sustainability and ecologically friendly. He requested the Board's authorization to prepare a draft application to the Texas Commission on Environmental Quality ("TCEQ") to implement the treatment product. He noted that the application would be presented to BGE and Inframark before it is sent to the TCEQ. Discussion ensued regarding what products the District currently uses. Mr. Jenkins stated that the District currently uses bleach and polyphosphates, which cost the District

roughly \$70,000 a year. Mr. Feriante stated that the treatment product would save the District money by cutting the cost approximately in half. Discussion ensued.

Upon motion by Director Mielke, seconded by Director House, after full discussion and the question being put to the Board, the Board voted unanimously to authorize Mr. Feriante to move forward with preparing the application for the TCEQ.

- 3. **Minutes.** Proposed minutes of the meeting of March 16, 2023, previously distributed to the Board, were presented for approval. Upon motion by Director Mielke, seconded by Director Lopez, after full discussion and the question being put to the Board, the Board voted unanimously to approve the minutes of the meeting of March 16, 2023, as presented.
- 4. **Review Tax Assessor and Collector's Report and authorize payment of certain bills.** The President recognized Ms. Loaiza, who reviewed with the Board the Tax Assessor and Collector's Report, a copy of which is attached hereto as *Exhibit B*. She reported that 97.1% of the District's 2022 taxes had been collected as of March 31, 2023.
  - Ms. Loaiza stated that there is one wire and five checks being presented for Board approval.

Ms. Loaiza presented to and reviewed with the Board the Delinquent Tax Report, a copy of which is attached hereto as *Exhibit C*.

Ms. Loaiza presented to and reviewed with the Board a list of apartments within the District, a copy of which is attached as *Exhibit D*. She reported that recently within Harris County there have been incidences of apartments changing their designation to tax exempt entities. Discussion ensued. Ms. Ellison stated that she can provide more information regarding this issue at the next meeting. Mr. Isgur joined the meeting at this time.

Upon motion by Director Mielke, seconded by Director Lopez, after full discussion and the question being put to the Board, the Board voted unanimously to approve the Tax Assessor and Collector's Report and to authorize payment of check numbers 1164 through 1168 from the Tax Account to the persons, in the amounts, and for the purposes stated in the report.

5. Review Bookkeeper's Report, authorize payment of bills and approve Investment Report. The President recognized Ms. Kay, who presented to and reviewed the Bookkeeper's Report, the Investment Report, and the Deposit Collateral Report, copies of which are attached hereto as *Exhibit E*. She noted that she will send a draft budget out for review tomorrow.

Ms. Kay reviewed the revenue and expenses included in report. She stated that there are 26 checks for the Board's approval. She reported on the ten month budget comparison and cash flow comparison. She reported on the Investment and Collateral Reports for the month of March. Discussion ensued.

Upon motion by Director House, seconded by Director Mielke, after full discussion and the question being put to the Board, the Board voted unanimously to accept the Bookkeeper's

Report and to authorize payment of check numbers 1461 through 1486 from the Operating Account to the persons, in the amounts, for the purposes stated therein.

- 6. **Approve budget for fiscal year ending May 31, 2023.** This item was deferred.
- 7. Review Operations Report and authorize District maintenance and termination of delinquent accounts. The President recognized Mr. Jenkins, who reviewed the Operations Report for March 2023, a copy of which is attached as *Exhibit F*.
- Mr. Jenkins reported a 96.6% accountability for the period February 25, 2023-March 23, 2023.
- Mr. Jenkins reviewed the Executive Summary, the Major Maintenance Summary for March, and the delinquencies. He reported that 170 letters were mailed, 49 delinquent tags were hung, and 16 accounts were disconnected for non-payment. He reported that there are four accounts for consideration to be sent to collections, totaling \$2,656.20.
- Mr. Jenkins reviewed the Annual Identity Theft Prevention and Protection report, a copy of which is attached to the Operator's Report. He stated that there were no red flag incidents detected or to be reported.

Upon motion by Director Lopez, seconded by Director House, after full discussion and the question being put to the Board, the Board voted unanimously to approve the Operations Report, to approve termination of the delinquent accounts in accordance with the terms of the District's Rate Order and to send the four accounts totaling \$2,656.20 to collections.

- 8. **Discuss hurricane preparedness.** The President recognized Mr. Jenkins, who stated that Inframark has topped off the generators and that the District is prepared for hurricane season. The President reminded Board member to notify him if they are out of town so he is able to reach them during emergencies.
- 9. **Report of Owner's Representative on construction progress and any necessary action**. The President recognized Mr. Bob Thomas, who introduced Ms. Jasso to the Board. He then provided an update on the Waterline Replacement, Phase 3 project. He stated that the project has been broken out into six sections. He presented to and reviewed with the Board a construction schedule/progress report spreadsheet, a copy of which is attached hereto as *Exhibit G*. He noted that there were no accidents in March. Mr. Guerrero provided an update.

Mr. Guerrero informed the Board that a resident requested one of the old fire hydrants that was removed. It was determined that the old hydrants no longer belong to the District, but belong to G&A, so G&A can consider the resident's request.

Mr. Bob Thomas noted that the spreadsheet will be updated every Monday, and that he can provide the updated copy to the Board.

The President suggested that Mr. Bob Thomas may want to consider removing "safety"

from his business' name, so there is no presumption that the company is acting as a safety inspector on the Waterline Replacement, Phase 3 project.

10. Review Engineer's Report, authorize necessary capital projects, authorize capacity commitments, review bids and award construction contracts. The President recognized Mr. Bailey, who presented to and reviewed with the Board the Engineer's Report, a copy of which is attached hereto as *Exhibit H*.

Mr. Bailey stated that BGE has begun the 2023 tank inspections and will present their findings at a future meeting.

Mr. Bailey reported on the Waterline Replacement, Phase 3 project, stating that the contractor, G&A, continues pipe installation on the project. He presented and recommended approval of Pay Estimate No. 3 in the amount of \$112,275.00. He stated that the scope of phase 3 includes Pinehurst of Atascocita Section 1, Pinehurst of Atascocita Section 9, and Golf Villas of Atascocita (Pinehurst of Atascocita Section 3, Reserve A). He stated that BGE has revised the construction plans to remove the two waterline interconnect tie-ins with HCMUD 151 in Pinehurst of Atascocita Section 1 as previously discussed.

Mr. Bailey reported on the Waterline Replacement, Phase 4 project, stating that BGE is addressing agency review comments on the Phase 4 waterline replacement project in anticipation of resubmittal for final approvals. He stated that Phase 4 will fill in the remaining areas between the first three phases and will have a similar quantity of waterline replacement as Phase 3. He noted that the scope of Phase 4 includes Pinehurst of Atascocita Section 7, Pinehurst of Atascocita Section 11, Atascocita Shores Section 3, and Atascocita Shores Section 5. The President requested that Mr. Bailey confirm if it is Atascocita Shores Section 3, or Atascocita Shores Section 11.

Mr. Bailey discussed the Lift Station No. 1 Site Improvements. He stated that the contractor, C3 Constructors, LLC, is substantially complete with the project. He stated that last month, a proposal in the amount of \$9,960 from a different contractor was discussed regarding staining of the new brick. He said C3 Constructors, LLC is willing to pay for this contract work. He discussed the staining of the gate. The President stated that he can review the color options and select an option.

Mr. Bailey reported on the Drainage Channel Improvements near the apartments. He stated that BGE will evaluate options for improving the drainage in the areas of the channel downstream of the Point Hole 2 culvert crossing, including possible replacement of the culverts through the apartments and desilting the channel upstream of the apartments.

Mr. Bailey reported on the Pine Green Lane Sanitary Sewer Replacement. He stated that the Notice to Proceed was issued to the contractor, Bull-G Construction, LLC, on January 23, 2023. He stated that the contractor is finishing work on the project this week and still needs to replace the damaged fence and clean up the site. He noted that BGE does not have a pay estimate to present for approval. He noted that BGE is presenting and recommending approval of an invoice to Ninyo & Moore for construction materials testing services in the amount of \$2,201.25. He stated that the purpose of the project is to address multiple sags in the back-of-lot sanitary sewer line, which over time are causing clogs. He noted that the design includes a new, deeper sanitary sewer

line in this area that can be installed via trenchless construction, with relatively minor impact on the surface.

Mr. Bailey discussed the Additional Drainage Areas. He stated that one of these areas is the drainage channel outfall to Atascocita Shores. He stated that BGE has provided the exhibit with additional survey topo shots of the drainage channel to Eric Heppen of Harris County Precinct 3 and that BGE is now awaiting further feedback. He stated that the goal is to continue the dialogue regarding a possible partnership on improvements to the drainage channel.

Mr. Bailey reported the Atascocita Joint Operations Board ("AJOB") met on Tuesday. He stated that the WWTP rehabilitation project is underway and the new sluice gates are scheduled for delivery in June.

Mr. Bailey reported on Development Plan Reviews. He stated that BGE received and reviewed plans for a proposed buildout for a D1 Sports in the Atascocita Plaza Shopping Center at 7040-B FM1960 E.

Upon motion by Director House, seconded by Director Lopez, after full discussion and the question being put to the Board, the Board voted unanimously to: (1) approve the Engineer's Report; (2) approve Pay Estimate No. 3 in the amount of \$112,275.00 to G&A; (3) approve the proposal in the amount of \$9,960 for the staining of the bricks for the Lift Station No. 1 Site Improvements; (4) authorize the contractor to stain the gate at the Lift Station No. 1 Site Improvements, and (5) approve invoice to Ninyo & Moore in the amount of \$2,201.25 for Pine Green Lane Sanitary Sewer Replacement.

11. Consider FM 1960 Widening issues, including change orders and contractor damages. The President recognized Mr. Bailey, who stated that once the supplemental agreement with Texas Department of Transportation ("TxDOT") is approved, then BGE can move forward with the invoice. He noted that the invoice is over one million dollars.

Upon motion by Director Mielke, seconded by Director House, after full discussion and the question being put to the Board, the Board voted unanimously to approve the supplemental agreement with TxDOT and authorize its execution by the President.

Mr. Jenkins stated that discussions with Webber are ongoing. Discussion ensued regarding back charges to Tachus contractors for damage to water lines. Ms. Ellison stated that NRF will send a letter to Tachus requesting reimbursement.

- 12. Discuss and take action in connection with District communications and website. There was no report.
- 13. Executive Session pursuant to Section 551.071 of the Open Meetings Act to discuss contemplated litigation and to have a private consultation with the Authority's attorney on a matter in which the duty of the attorney to the governmental body under the Rules of Professional Conduct requires confidentiality. Upon motion by Director Mielke, seconded by Director Lopez, after full discussion and the question being put to the Board, the Board voted unanimously to enter into executive session at 4:54 p.m. pursuant to Section 551.071

of the Open Meetings Act to discuss contemplated litigation and to have a private consultation with the Authority's attorney on a matter in which the duty of the attorney to the governmental body under the Rules and Professional Conduct requires confidentiality. At this time, all persons left the meeting except the Board, Ms. Ellison, Ms. Maher, Mr. Bailey and Mr. Isgur.

- 14. **Return to open session.** Upon motion by Director House, seconded by Director Lopez, after full discussion and the question being put to the Board, the Board voted unanimously to enter into open session at 5:24 p.m.
- 15. Any necessary action in connection with condemnation of property of Atascocita 1692 LLC for relocation of water line due to 1960 widening. Upon motion by Director Lopez, seconded by Director House, after full discussion and the question being put to the Board, the Board voted unanimously to authorize Ms. Isgur to prepare for mediation and to give authority to the President to act on behalf of the District.
  - Mr. Jenkins rejoined the meeting at this time.
  - 16. **Other director and consultant reports.** There were no reports.

THERE BEING NO FURTHER BUSINESS TO COME BEFORE THE BOARD, the meeting was adjourned.

\* \*

The above and foregoing minutes were passed and approved by the Board of Directors on May 18, 2023.

President, Board of Directors

ATTEST:

Secretary, Board of Directors

(DISTRICT SEAL)

#### HARRIS COUNTY MUNICIPAL UTILITY DISTRICT NO. 132 NOTICE

In accordance with chapter 551, Texas Government Code and Section 49.063, Texas Water Code, both as amended, take notice that the Board of Directors of Harris County Municipal Utility District No. 132 will meet in regular session, open to the public, at the **Atascocita Waste Water Treatment Plant, 5003 Atascocita Road, Humble, Texas 77346**, at **3:00 p.m.** on Thursday, **April 20, 2023**. At this meeting, the Board will consider the following matters:

- 1. Receive comments from the public (3 minutes maximum per person);
- 2. Presentation on water treatment product;
- 3. Approve minutes of meetings of March 16, 2023;
- 4. Approve Tax Assessor and Collector's Report and authorize payment of bills;
- 5. Approve Bookkeeper's Report, authorize payment of bills, review investment report and any necessary changes;
- 6. Approve budget for fiscal year ending May 31, 2023;
- 7. Approve Operations Report, and authorize District maintenance and termination of delinquent accounts;
- 8. Discuss hurricane preparedness;
- 9. Report of Owner's Representative on construction progress and any necessary action;
- 10. Approve Engineer's Report, authorize necessary capital projects, authorize capacity commitments; review bids and award construction contracts;
- 11. Consider FM 1960 Widening issues, including change orders and contractor damages;
- 12. Discuss and take action in connection with District communications and website;
- 13. Executive Session pursuant to Section 551.071 of the Open Meetings Act to discuss contemplated litigation and to have a private consultation with the Authority's attorney on a matter in which the duty of the attorney to the governmental body under the Rules of Professional Conduct requires confidentiality;
- 14. Return to open session;
- 15. Any necessary action in connection with condemnation of property of Atascocita 1692 LLC for relocation of water line due to 1960 widening;
- 16. Other director and consultant reports, and such other matters as may properly come before it.



If, during the course of the meeting covered by this Notice, the Board should determine that a closed or executive session of the Board should be held or is required in relation to any agenda item included in this Notice, then such closed or executive meeting or session, as authorized by the Texas Open Meetings Act, will be held by the Board at the date, hour, and place given in this Notice concerning any and all subjects for any and all purposes permitted by Sections 551.071-551.084 of the Texas Government Code and the Texas Open Meetings Act, including, but not limited to, Section 551.071 - for the purpose of a private consultation with the Board's attorney on any or all subjects or matters authorized by law.

Persons with disabilities who plan to attend this meeting and would like to request auxiliary aids or services are requested to contact the District's paralegal at (713) 651-5589 at least three business days prior to the meeting so that appropriate arrangements can be made.

# CERTIFICATE OF POSTING NOTICE OF MEETING OF BOARD OF DIRECTORS

THE STATE OF TEXAS
COUNTY OF HARRIS
HARRIS COUNTY MUNICIPAL UTILITY DISTRICT NO. 132

con con con

Notice posted the 2023 April that certify hereby on Municipal Utility County Harris Directors of of Board Meeting of the glass hereto, in a attached is of which District No. 132, a true copy District's water the of grounds the located enclosed bulletin on board plant at 8502 Rebawood, Humble, Texas, within said political subdivision, as required by EXECUTED this 4 day of April 2023. law.

50355440

#### **Jane Maher**

From: Russell Lambert <russ@texasnetwork.com>

Sent: Thursday, April 13, 2023 8:50 PM

To: Jane Maher

Cc:The Texas Network; Solana MortonSubject:RE: HCMUD No. 132 April Posting

#### **Posted**

https://www.hcmud132.com/meetings/index.html

From: Jane Maher < jane.maher@nortonrosefulbright.com>

Sent: Thursday, April 13, 2023 2:39 PM

To: Russell Lambert < russ@texasnetwork.com>

Cc: The Texas Network < support@texasnetwork.com>; Solana Morton < solana.morton@nortonrosefulbright.com>

Subject: HCMUD No. 132 April Posting

Hi Russ,

Please post the attached agenda to the website and return the COP at your earliest convenience.

Thanks,

Jane Maher | Senior Paralegal Norton Rose Fulbright US LLP 1301 McKinney, Suite 5100, Houston, Texas 77010-3095, United States Tel +1 713 651 5589 | Fax +1 713 651 5246 jane.maher@nortonrosefulbright.com

#### NORTON ROSE FULBRIGHT

Law around the world nortonrosefulbright.com

**CONFIDENTIALITY NOTICE:** This email, including any attachments, is confidential and may be privileged. If you are not the intended recipient please notify the sender immediately, and please delete it; you should not copy it or use it for any purpose or disclose its contents to any other person. Norton Rose Fulbright entities reserve the right to monitor all email communications through their networks.

Norton Rose Fulbright Australia, Norton Rose Fulbright LLP, Norton Rose Fulbright Canada LLP, Norton Rose Fulbright South Africa Inc and Norton Rose Fulbright US LLP are separate legal entities and all of them are members of Norton Rose Fulbright Verein, a Swiss verein. Norton Rose Fulbright Verein helps coordinate the activities of the members but does not itself provide legal services to clients. Details of each entity, with certain regulatory information, are available at nortonrosefulbright.com.

#### TAX COLLECTOR'S OATH

Harris County MUD 1323 STATE OF TEXAS
COUNTY OF Harris
BRENDA MCLAUGHLIN, BEING duly sworn, states that she is the Tax Collector for the above named taxing unit and that the foregoing contains a true and correct report, accounting for all taxes collected on behalf of said taxing unit during the month therein stated.
Brenda MCLAUGHLIN
SWORN TO AND SUBSCRIBED BEFORE ME, this 2th day of pril, 2023.
NOTARY PUBLIC, STATE OF TEXAS
(SEAL)  MICHELLE GUERRERO Notary ID #11179075 My Commission Expires April 10, 2026
Submitted to Taxing Unit's Governing Body on $\frac{4/20/23}{}$ .

# HARRIS COUNTY M.U.D. #132 TAX ASSESSOR/COLLECTOR'S REPORT

3/31/2023

Taxes Receivable: 8/31/2022 \$ 56,303.52 Reserve for Uncollectables ( 33,213.36) 895.38 Adjustments \$ 23,985.54 Original 2022 Tax Levy \$ 527,124.90 Adjustments 570,155.69 43,030.79 Total Taxes Receivable \$ 594,141.23 Prior Years Taxes Collected \$ 3,549.78 2022 Taxes Collected ( 97.1%) \_\_\_\_\_553,893.02 557,442.80 Taxes Receivable at: 3/31/2023 \$ 36,698.43 2022 Receivables:

16,262.67

bob leared interests

Debt Service

Maintenance

11111 Katy Freeway, Suite 725 Phone: (713) 932-9011 Houston, Texas 77079-2197 Fax: (713) 932-1150

		Month of 3/2023	Fiscal to Date 6/01/2022 - 3/31/2023
Beginning Cash Balance	\$	120,958.79	80,614.54
Receipts:			
Current & Prior Years Taxes Penalty & Interest Additional Collection Penalty Stale Dated Checks Overpayments NSF Fee Collected Funds Pending Certification Refund - due to adjustments		2,217.08 237.43 .01 55.64 22.37 3.27 235.38	1,572.12 240.79 2,322.62 30.00 5.27 17,707.10
Unpaid Account Notice to Purchaser Rendition Penalty Refund Rendition Penalty	_	10.78	234.81 10.00 123.30 .39
TOTAL RECEIPTS	\$	2,781.96	573,137.27
Disbursements:			
Atty's Fees, Delq. collection CAD Quarterly Assessment Publications, Legal Notice Refund - due to adjustments Refund - due to overpayments Tax A/C Bond Premium Transfer to General Fund Tax Assessor/Collector Fee Unpaid Account Rendition Penalty CAD Portion Postage/Deliveries Supplies Audit Preparation NSF Fee to BLI Additional Services - BLI Records Maintenance Copies Notice to Purchaser Mileage Expense Meeting Attendance Envelopes - May Del Stmts Check Cost Delinquent Report Assistance Positive Pay Tax Code 26.16 & 26.17		1,004.00 2,843.47 571.42 30,000.00 2,370.41 344.67 30.00 53.49	1,552.53 4,058.00 850.90 17,628.96 2,016.11 400.00 510,000.00 23,524.55 234.81 5.35 2,410.54 658.98 250.00 30.00 495.00 120.00 975.88 10.00 512.16 300.00 64.50 110.25 465.00 250.00 330.00
TOTAL DISBURSEMENTS	(\$	37,242.46)	( 567,253.52)
CASH BALANCE AT: 3/31/2023	\$_	86,498.29	86,498.29

#### Disbursements for month of April, 2023

Check@	Payee	Description	Amount
1164 1165 1166 1167	W/T to General Fund 4/17/23 Johnson Beth E McFall Richard L & Jennifer Target Store #2389 Patten Title Company	Transfer to General Fund Refund - due to adjustments Refund - due to adjustments Refund - due to adjustments Refund - due to overpayments	\$ 10,000.00 9.24 30.40 195.74 22.37
1168	Bob Leared	Tax Assessor/Collector Fee	 3,788.18
TOTAL DIS	BURSEMENTS		\$ 14,045.93
Remaining	Cash Balance		\$ 72,452.36

Stellar Bank

#### HISTORICAL COLLECTIONS DATA

Year	Collections Month Of 3/2023	Adjustments To Collections 3/2023	Total Tax Collections at 3/31/2023	Total Taxes Receivable at 3/31/2023	Collection Percentage
2022 2021 2020 2019 2018 2017 2016 2015 2014 2013 2012 2011 2010 2009 2008 2007 2006 2005 2004 2003 2002 2001 2000 1999 1998 1997 1996 1995 1994 1999 1998 1999 1988 1987 1986 1985 1984	2,041.04 411.42	235.38-	553,893.02 550,057.39 565,855.66 559,858.60 531,398.39 566,485.36 567,751.32 577,150.48 596,220.43 592,701.33 698,937.26 987,519.33 1,454,093.59 1,522,906.66 1,474,164.14 1,439,191.03 1,280,418.91 1,774,756.21 2,007,456.15 1,898,821.26 1,765,848.46 1,702,889.94 1,606,559.30 1,508,261.67 1,418,394.68 1,404,559.60 1,351,231.35 1,272,691.77 1,190,627.58 1,118,809.31 1,064,724.10 1,010,235.99 1,038,281.57 1,084,280.96 1,084,794.90 1,157,367.54 1,158,289.16 970,629.19	16,262.67 4,036.92 1,879.52 2,180.16 1,124.16 793.22 635.05 491.64 337.11 328.81 281.88 566.48 862.60 812.42 794.53 619.95 618.59 688.28 164.64 786.24 170.52 176.40 191.10 199.19 202.86 211.83 219.32 223.73 214.91 212.39 211.68 199.63	97.148 99.271 99.669 99.612 99.789 99.860 99.888 99.915 99.945 99.945 99.947 99.947 99.947 99.957 99.957 99.957 99.952 99.959 99.990 99.990 99.988
	(Percentage o	of collections same	period last year	97.599	)

#### HISTORICAL TAX DATA

Year	Taxable Value	SR/CR	Tax Rate	Adjustments	Reserve for Uncollectibles	Adjusted Levy
2022	750,204,825	07 / 07	.076000	43,030.79		570,155.69
2021	667,583,454	19 / 19	.083000	74,314.15		554,094.31
2020	645,165,857	30 / 30	.088000	75,412.17	10.62	567,735.18
2019	624,487,703	41 / 41	.090000	71,249.51		562,038.76
2018	591,695,143	51 / 51	.090000	36,152.89	3.24	532,522.55
2017	601,697,478	59 / 59	.094300	21,502.73	122.08	567,278.58
2016	591,708,588	63 / 63	.096100	23,831.22	245.70	568,386.37
2015	564,425,627	73 / 73	.102400	50,423.60	329.61	577,642.12
2014	523,529,946	84 / 84	.114000	68,355.55	266.62	596,557.54
2013	474,682,503	63 / 63	.125000	44,328.86	324.17	593,030.14
2012	451,286,318	56 / 56	.155000	40,300.52	274.77	699,219.14
2011	449,659,888	78 / 78	.220000	131,465.45	1,166.21	988,085.81
2010	434,510,941	01/56	.335000	114,475.12	655.83	1,454,956.19
2009	454,980,097	01/51	.335000	132,656.05	464.49	1,523,719.08
2008	440,463,925	02/67	.335000	165,583.65	595.67	1,474,958.67
2007	411,626,399	01/10	.350000	137,381.75	882.02	1,439,810.98
2006	366,374,335	01/82	.350000	186,042.05	1,273.32	1,281,037.50
2005	386,345,294	01/73	.460000	149,733.52	1,744.16	1,775,444.49
2004	358,713,310	01/39	.560000	196,911.56	1,173.77	2,007,620.79
2003	339,570,610	04/35	.560000	257,924.17	1,987.94	1,899,607.50
2002	304,739,010	07/35	.580000	238,424.45	1,467.17	1,766,018.98
2001	284,211,440	16/39	.600000	137,823.36	2,202.30	1,703,066.34
2000	247,644,090	15 / 40	.650000	137,047.67	2,936.99	1,606,750.40
1999	223,008,520	11 / 34	.677500	157,458.98	2,457.95	1,508,460.86
1998	206,110,430	32 / 32	.690000	111,247.62	3,564.55	1,418,597.54
1997	199,883,920	00/00	.720520	68,339.32	944.39	1,439,259.21
L996	188,360,160	00/00	.746000	99,171.01	387.62	1,404,778.92
L995	177,642,980	00/00	.761000	66,551.99	408.58	1,351,455.08
L994	174,220,060	00/00	.731000	18,255.63	634.49	1,272,906.68
L993	165,026,400	00/00	.722400	1,074.65	1,261.79	1,190,839.97
L992	155,553,340	00/00	.720000	197.21	962.10	1,119,020.99
L991	157,621,010	00/00	.679000	199.63	1,608.93	1,064,923.73
L990	155,659,125	00/00	.650000		1,547.84	1,010,235.99
L989	159,958,894	16/16	.650000	498.61-	952.63	1,038,281.57
L988	155,029,730	18/18	.700000	620.55-	306.60	1,084,280.96
1987	155,113,920	00/00	.700000	953.33-	49.21	1,084,794.90
1986	165,338,220	00/00	.700000			1,157,367.54
1985	165,469,880	00/00	.700000			1,158,289.16
1984	138,661,313	00/00	.700000			970,629.19

#### TAX RATE COMPONENTS

Year	Debt Service Rate	Debt Service Levy	Maintenance Rate	Maintenance Levy
2022 2021 2020 2019 2018 2017 2016 2015 2014 2013 2012 2011 20008 20005 20005 20004 20005 20001 20000 20000 1999 1998 1999 1999 1999 1999 1999	.009100 .009600 .015900 .027500 .030000 .125000 .240000 .240000 .240000 .250000 .360000 .400000 .400000 .510000 .637500 .650000 .680000 .727000 .697000 .6990000 .6990000 .6490000 .620000	54,742.67 56,779.47 89,692.46 143,906.44 142,327.23 270,665.49 561,412.37 1,042,356.66 1,091,619.62 1,056,686.79 1,028,436.39 915,026.77 1,389,478.30 1,434,014.82 1,356,862.47 1,217,944.17 1,447,606.39 1,507,873.39 1,507,873.39 1,507,873.39 1,419,400.43 1,336,360.02 1,358,319.30 1,336,987.94 1,291,074.63 1,213,701.75 1,137,430.20 1,072,395.08 1,017,872.63 963,609.76	Rate .076000 .083000 .088000 .098000 .090000 .090000 .086500 .086500 .086500 .095000 .095000 .095000 .095000 .100000 .100000 .100000 .160000 .160000 .160000 .180000 .040000 .040000 .040000 .040000 .034000 .034000 .032400 .032400 .030000 .030000	570,155.69 554,094.31 567,735.18 562,038.76 532,522.55 512,535.91 511,606.90 487,949.66 452,651.10 450,702.91 428,553.65 426,673.44 412,599.53 432,099.46 418,271.88 411,374.59 366,010.73 385,966.19 573,605.97 542,745.03 548,074.81 255,459.95 98,877.01 89,060.43 82,237.52 80,939.91 67,790.98 60,380.45 59,204.93 53,409.77 46,625.91 47,051.10 46,626.23
1989 1988 1987 1986 1985 1984	.620000 .670000 .670000 .670000 .670000	990,360.93 1,037,811.82 1,038,303.74 1,107,766.12 1,108,648.25 929,030.84	.030000 .030000 .030000 .030000 .030000	47,920.64 46,469.14 46,491.16 49,601.42 49,640.91 41,598.35

#### Notes:

- \$ 235.38 REPORTED AS TAXES COLLECTED ON A PRIOR REPORT.

  TRANSFERRED TO REFUND OF ADJUSTMENTS DUE TO CAD

  C/R #7. 2022 MULTIPLE ACCOUNTS.
- \$ 3.27 APPLIED AS FUNDS PENDING CERTIFICATION. 9900-224-5418
- \$ 55.64 STALE DATED CHECK #1061 ISSUED 6/22. 0161-002-0140

Tax Exemptions:	2022	2021	2020
Homestead	.20000	.20000	.20000
Over 65	40,000	40,000	40,000
Disabled	100,000	100,000	100,000

#### Last Bond Premium Paid:

Payee	Date of Check	Amount
McDonald & Wessendorff	12/12/2022	400.00
1/24/2023 - 1/24/2024		

Adjustment Summary:	2022	
10/2022	/ ROLL 002	34,690.36
11/2022	/ ROLL 003	7,077.76
12/2022	/ ROLL 004	3,305.04
1/2023	/ ROLL 005	727.61
2/2023	/ ROLL 006	2,707.42-
3/2023	/ ROLL 007	62.56-
TOTAL		43,030.79

#### HARRIS COUNTY M.U.D. #132 Homestead Payment Plans

		Tax	Last Payment	Last Payment	Balance
Account	no.	<u>Year</u>	Amount	<u>Date</u>	<u>Due</u>
*Total	Count 0				
(I) - BLI	Contract	(A) -	- Delinquent	Attorney	Contract

#### Standard Payment Plans

		Last	Last	
	Tax	Payment	Payment	Balance
Account no.	<u>Year</u>	<u>Amount</u>	<u>Date</u>	<u>Due</u>

\*Total Count 0

#### PERDUE, BRANDON, FIELDER, COLLINS & MOTT, L.L.P. HARRIS COUNTY M.U.D. # 132 DELINQUENT TAX REPORT

April 20, 2023

Delinquent 2022 personal property accounts have been turned over to us for collection. We are reviewing the accounts in preparation to send initial demand letters and begin phone calls. In early July, we will begin working on 2022 real property accounts.

### I. Lawsuits have been filed on the following accounts; where appropriate, delinquent 2022 taxes are included in the suits.

Account #	Name	Year	Base Tax
1. 114-377-005-0032	Ladamian Rashad Collins — 8630 Summit Pines Dr.	2019-2021	570.09
	We intervened in a suit filed by Harris County; judgment		
	was signed on 12/13/2022. The county has not set the		
	property for tax sale at this time; we will monitor the case.		
2. 114-375-024-0006	Joseph B. Stewart — 8318 Rebawood Dr.	2020-2021	459.05
	Suit filed; judgment was signed on 4/25/22 and the		
	judgment is final. The property is set for tax sale on		
	5/2/23. He also owes another client we represent.		
3. 2208744	Troy D. Hitt/Crossfit Haste — personal property at 8090	2015-2019	438.63
	FM 1960 E		
	Suit filed. Judgment was signed on 6/5/2020 and the		
	judgment is final. An abstract of judgment has been filed.		
	A judgment letter was sent to the owner advising that the		
	account needs to be paid but the letter was returned by the		
	post office. The 2020 taxes (base tax of \$83.28) are also		
	delinquent but are not included in the suit because they		
	were not delinquent at the time of judgment.		
4. 106-561-000-0012	Harold E. Strohmann — 20414 Sunny Shores Dr.	2021	223.13
	We intervened in a suit filed by Harris County; we will		
	monitor the case.		
5. 2131196	G E S Greystone Energy Service — vehicle account at	2018-2021	174.86
	8339 Bunker Bend Dr.		
	Suit filed; service is completed. A hearing date will be set		
	shortly. They also owe another client we represent.		
6. 106-557-000-0012	Roy Gunter — 8119 Fairway Ln	2021	171.90
	Suit filed; service is completed. A hearing date will be set.		
7. 121-265-002-0053	John B. Burns — 18602 Atasca Oaks Dr.	2020	162.80
	Suit filed; service is completed A hearing date will be set.		
	He also owes another client we represent.		
8. 114-377-005-0014	Lewis C. & Debra Fraser — 8723 Pines Place Dr.	2021	130.71
	We intervened in a suit filed by Harris County; we will		
	monitor the case.		
9. 123-019-001-0001	Latonya & Charles Wyatt — 20815 Kings Crown Ct	2021	105.82
	Suit filed; we recently received <b>payment in full</b> and we		
	will forward the payment to the tax office shortly. They		
	also owe another client we represent.		

Account #	Name	Year	Base Tax
10. 2208959	Atascocita Family Dentistry — personal property at 7058	2018-2020	89.06
	FM 1960 E		
	Suit filed; judgment was signed on 1/31/23 and the		
	judgment is final. An abstract of judgment has been filed		
	and a judgment letter has been sent to the owner. They		
	also owe another client we represent.		
11. 2219313	Touchstone Wireless Inc. — 6440 FM 1960	2015	76.13
	Suit filed; judgment was signed on 8/11/2020. The		
	judgment is final. They also owe another client we		
	represent.		

II. The following property owners have an over-65 or disability deferral.

Ac	count #	Name	Year	Base Tax
1.	106-550-000-0006	Patricia K. Spadachene — 7727 Hurst Forest Dr.	2005-2020	3,152.87
2.	106-552-000-0005	Nancy L. Rutherford — 19619 Sweetgum Forest Dr.	2003 &	2,327.71
			2006-2011	
			&	
			2013-2014	
			&	
			2016	
			&	
			2020-2021	
3.	114-375-009-0027	Richard Ambrose — 8302 Bunker Bend Dr.	2008-2021	1,938.79
4.	114-377-004-0042	John D. & Zane E. Holloway — 8503 Pines Place Dr.	2015-2021	448.94
5.	106-482-000-0048	Colin & Joyce Henderson — 8303 Amber Cove Dr.	2021	193.95
6.	106-480-000-0009	Raveewan Harrison — 19503 Shady Cove Ln	2021	119.28

III. Other accounts with base tax greater than \$250.

Ac	count #	Name	Year	Base Tax
1.	114-302-003-0014	Golf Villas Association — Common Area Golf Villas of	1991-2021	3,768.60
		Atascocita on Deaton Dr.		
		We are reviewing title work in preparation for suit.		
2.	120-418-001-0005	Rene Montoya — 19619 Fairway Island Dr.	2021	276.09
		Paid in full.		
3.	2195740	Styles for Less — personal property at 6625 FM 1960 E	2017	128.31
		The owner has filed for bankruptcy protection; a claim has		
		been filed on behalf of the District.		

This report covers accounts with base tax greater than \$250 and all accounts in suit, bankruptcy or deferral.

Report frequency: Quarterly Date of last report: January 19, 2023

HAF	RRIS COUNTY M.U.D. #132 P	ROPERTY CODE REPORT 4	1/20/23 10:19	:30 Page	1	
		District 325				
Account#	Property owner	Property Locat	ion	Taxable Value	Tax Levy	Total Units
	B1 - REAL RESIDENTIAL MULTI FAMI					
0100-099-0001	CHA HOLDING LTD	8300 FM 1960 RD E 208 7734	-6	21,663,538	16,464.29	208
0111-000-0120	LODGE AT WESTLAKE APARTMENTS LP	8710 FM 1960 RD 108 77346		4,377,808	3,327.13	108
0203-000-0003	MACK HUMBLE LLC	19780 ATASCOCITA SHORE	S DR 240 7734	21,957,936	16,688.03	240
0100-000-0180	RAVIKRISHNA LTD PARTNERSHIP	8311 FM 1960 RD E 165 7734	-6	12,323,871	9,366.14	<b>16</b> 5
Count 4				60,323,153	45,845.59	721
				Per Year/Per Apt:	63.59	
				Per Month/Per Apt:	5.30	



# Myrtle Cruz, Inc.

 $3401\ Louisiana\ St,\ STE\ 400\ . Houston,\ Tx\ 77002-9552\ .\ (713)759-1368\ .\ fax\ 759-1264\ .\ email\ first\_last@mcruz.com$ 

HARRIS CO. MUD # 132	
Cash Report for Meeting of April 20th, 2023	
GENERAL OPERATING FUND (1620P) : CENTRAL BANK 6009166	
Previous cash balance, March 16th, 2023	355,085.57
plus:       1150:       water & sewer revenue.         plus:       2161:       customer meter deposits.         plus:       4202:       inspection fees.         plus:       4300:       reg wtr auth revenue.         plus:       03/12       interest.         plus:       03/14       trf frm Wallis CD.         plus:       03/14       AWBD refund ck 1145.         plus:       03/21       City of Houston SPA ck 21040974.         plus:       03/24       HC151         plus:       03/24       HC153         ls1       share ck 1603.         plus:       03/24	790.00 2,875.20 90,309.85 836.20 127.60 10,889.49 430.00
Total Deposits :	483,114.46
less: rvs 1/31 corr. less: 03/09 dep ret. less: 03/15 dep ret. less: 03/23 dep ret. less: 03/31 serv chrg. less: 03/31 serv chrg. less: 04/07 IRS payroll tax.	273.30 578.00
less checks completed at or after last meeting: 1419 VOID CK 1419 not used	0.00 111,109.55
6328 reg wtr auth assessm 21,602.55 6328 reg wtr auth assessm 89,507.00	
1459 Centerpoint Energy; 5 loc 2/23-3/24	169.03
1460 Hudson Energy; 5 acts 1/25-2/23	10,385.46
Beginning cash balance, April 20th, 2023	713,861.43
less checks to be presented at this meeting:  1461 Tim Stine; 03/16,2/24,3/21,3/10 director fees	538.10
1462 Don House; 03/16 director fees	138.52
1463 Gregg Mielke; 03/16 director fees	138.52
1464 Michael Whitaker; 03/16.3/10,2/24 director fees	415.57

#### HARRIS CO. MUD # 132

Cash Report for Meeting of April 20th, 2023 Page: 2	
6310 regular meeting 150.00 6514 payroll taxes 34.43- 6310 2/24 TX DOT 150.00 6310 3/10 mtg 150.00	
1465 Norton Rose Fulbright US LLP; 9495431868 thr 3/31 1466 Myrtle Cruz, Inc.; Mar bookkeeping/exp	7,692.22 2,830.66
1465 Norton Rose Fulbright US LLP; 9495431868 thr 3/31	16,314.20
6340 office expenses 5,199.14 6332 fuel surcharge 32.56  1468 Inframark LLC; 1145667 billing operations 6235 r&m-lift station1 14,032.05 6235 r&m-lift stations 1,989.42 6235 r&m - sewer 13,714.93 6135 r&m - water 42,242.80 6135 r&m - water plant 12,522.39 6275 inspections 1,659.20 6342 chemicals WP 8,358.41 6324 laboratory fees 484.00 6332 administrative 342.65  1469 Atascocita Joint Operations Board; Apr Sch B & C	95,345.85
1469 Atascocita Joint Operations Board; Apr Sch B & C	39,229.20
6322 2231513 gen eng T 6,7/3.89 6322 2231513 SansewRhb 2,996.86 6322 3230047 wtrln ph4 15,201.05 6322 3230149 wtrlnrpl3 13,500.00 6322 2230404 wtrlnrpl4s A 27,000.00 6322 3230046 LS1 site AS 1,633.35	
6322 2230403 LS1 sitegen 3,608.79  1471 Stuckey's LLC; 3966	371.24 2,201.25 15,000.00 112,275.00 1,515.00
1476 McGinnis Lochridge LLP; inv 264110/266127/267118 Atasc 1692. 7395 miscellaneous expens 6,435.00 7395 miscellaneous expens 220.00 7395 miscellaneous expens 660.00	7,315.00
1477 Opendoor Lab Inc; 7819 Twelfth Fairway ln, pymt ref	56.00 19.00
1479 Jimmy Wheat; 20519 Riverside Pines dr, dep ref	32.15
1480 Gobar LLC; 8414 Pine Shores dr, pymt ref	59.70 9.00 59.70 382.75
1484 West Harris County Regional Water Authority; billing 1485 CenterPoint Energy; act @ 5 locations 1486 Hudson Energy; 5 acts	

#### HARRIS CO. MUD # 132

Cash Report for Meet	ing of April 20th, 2023	Page :	3	
03/31-03/31	previous cash balance 16 receipts 26 current checks other disbursements ending cash balance	< <	355,085.57 483,114.46 372,652.57 > 124,338.60 >	341,208.86
Bank of Brenha Lone Star Cap Independent Ba Wallis State I prev inte	8/20/2022 due 8/20/2023 am; 9/9/22 due 9/9/23 @2. ital Bank; 12/27/22 due 1 ank; 1/6/2023 due 1/6/202 Bank; 3/8/23 due 3/8/24 @	.50% L2/27/23 @4. 24 @4.25%	.55%	240,000.00 225,340.52 240,000.00 237,000.00 230,000.00
prev 02/28	r): xxxxxx2001	927,929.89 24,794.96 30,000.00		6,982,724.85
	previous investments deposits interest transfers ending investments		8,110,871.04 30,000.00 25,083.82 10,889.49-	8,155,065.37
GENERAL OPERATING FU	NDS AVAILABLE April 20th	, 2023		\$8,496,274.23

Operating Budget for Fiscal Year Ending 5/31/2023 Comparison as of 04/20/2023 Recap of Revenues and Expenditures

April 20, 2023 report

March 2023

	IVIE	arcn 2023				10 months	
	Cur	rent Period		Annual	Fisca	I Year-to-Date	
REVENUES	i i		Variance	Budget	Actual	Budget	
REVENUES	Actual	Budget	Variance	buuget	Actual	Budget	Variance
Operating Revenue	496,098.62	340,500	155,599	4,957,300	4,606,866.07	4,236,800	370,066
Water Revenue	68,312.41	45,000	23,312	660,000	582,645.91	555,000	27,646
Sewer Revenue	63,924.98	55,000	8,925	660,000	545,411.70	550,000	(4,588)
Surface Water Conversion	90,309.85	65,000	25,310	1,051,300	1,066,939.53	910,800	156,140
Shared LS(#1)	27,699.23	6,500	21,199	78,000	155,491.00	65,000	90,491
Penalty & Interest	836.20	6,000	(5,164)	72,000	51,425.57	60,000	(8,574)
Maintenance Taxes	30,000.00	25,000	5,000	520,000	510,000.00	495,000	15,000
Strategic Partnership Rev	215,015.95	138,000	77,016	1,916,000	1,694,952.36	1,601,000	93,952
Miscellaneous	0.00	0	0	0	0.00	0	0
Non-Operating Revenue	28,086.62	63,000	(34,913)	156,000	187,878.11	150,000	<i>37,878</i>
Taps & Inspections	2,875.20	62,500	(59,625)	150,000	25,198.67	145,000	(119,801)
Interest Income	25,211.42	500	24,711	6,000	162,679.44	5,000	157,679
Miscellaneous	0.00	0	0	0	0.00	0	0
TOTAL REVENUES	524,185.24	403,500	120,685	5,113,300	4,794,744.18	4,386,800	407,944
	Cur	rent Period		Annual	Fiera	l Year-to-Date	
EXPENDITURES	Actual	Budget	Variance	Budget	Actual	Budget	Variance
EXI ENDITORES	Actual	Dauget	variance	Daaget	Aotuai	Dauget	Variance
Operating	299,407.12	270,820	(28,587)	3,551,667	3,227,895.75	2,967,467	(260,429)
District Management	3,087.27	2,750	(337)	69,147	66,820.63	67,587	766
District Consultants	28,523.82	27,000	(1,524)	350,000	386,256.34	296,000	(90,256)
District Operations	267,796.03	241,070	(26,726)	3,132,520	2,774,818.78	2,603,880	(170,939)
Non-Operating	195,075.50	299,000	103,925	3,099,500	1,616,706.15	2,541,500	924,794
TOTAL EXPENDITURES	494,482.62	569,820	75,337	6,651,167	4,844,601.90	5,508,967	664,365
SURPLUS OR (DEFICIT)	29,702.62	(166,320)	196,023	(1,537,867)	(49,857.72)	(1,122,167)	1,072,309
Net Operating Income	196,691.50	69,680	127,012	1,405,633	1,378,970.32	1,269,333	109,637
Net Non-Operating Income	(166,988.88)	(236,000)	69,011	(2,943,500)	(1,428,828.04)	(2,391,500)	962,672
		0	indicates an unfa	vorable variance			
Beginning Balance	8,465,956.61				8,550,737.56		
Net Surplus or (Deficit)	29,702.62				(49,857.72)		
					*		
Deposits Received	790.00				29,634.75		
Deposits Refunded	(175.00)				(19,006.00)		
Prior mo corr to wtr rev	0.00			-	(40,248.36)		
Ending Balance	8,496,274.23	0.00	0.00		8,496,274.23		
Cash Report Balance	9 406 274 22	0.00	0.00				
Customer Deposits	8,496,274.23					0.00	0.5
•	212,691.84					0.00	
Operating Reserve	2,000,000.00					8,496,274.23	OP
Capital Projects Reserve	4,000,000.00					8,496,274.23	
Debt Service Reserve	0.00						
Net Funds Available	2,283,582.39						

Operating Budget for Fiscal Year Ending 5/31/2023 Comparison as of 04/20/2023 Breakout of Expenditures

						10 months	
ſ	Cu	rrent Period		Annual		Fiscal `	Year-to-Dat∈
	Actual	Budget	Variance	Budget	Actual	Budget	Variance
EXPENDITURES	, 10,00,00						
DISTRICT MANAGEMENT	3,087.27	2,750.00	(337)	69,147	66,820.63	68,887	2,066
Director Fees	1,350.00	900.00	(450)	13,050	11,700.00	11,100	(600)
Payroll Tax	652.27	350.00	(302)	397	1,221.32	587	(634)
Election Expense	0.00	0.00	0	0	0.00	0	ó
Travel Expenses/Registration	1,085.00	1,500.00	415	10,000	8,285.31	11,500	3,215
Membership Dues	0.00	0.00	0	700	750.00	700	(50)
Insurance & Bonds	0.00	0.00	0	45,000	44,864.00	45,000	136
				•	•		
DISTRICT CONSULTANTS	28,523.82	27,000.00	(1,524)	350,000	386,256.34	296,000	(90,256)
Legal Fees	7,692.22	6,500.00	(1,192)	78,000	149,798.28	65,000	(84,798)
Auditing Fees	0.00	0.00	0	18,000	18,500.00	18,000	(500)
Engineering - General	6,773.89	7,000.00	226	92,000	75,747.02	78,000	2,253
Accounting Fees	2,600.00	2,000.00	(600)	24,000	24,007.50	20,000	(4,008)
Operator	11,457.71	11,500.00	42	138,000	118,203.54	115,000.00	(3,204)
Operator Fees - General	11,457.71	11,500.00	42	138,000	118,203.54	115,000	(3,204)
Operator Fees - Special	0.00	0.00	0	0	0.00	0	0
DISTRICT OPERATIONS	267,796.03	241,070.00	(26,726)	3,132,520	2,774,818.78	2,595,600	(179,219)
Repairs and Maintenance	84,501.59	85,000.00	498	1,020,000	762,289.71	850,000	87,710
R&M - Water Plant	12,522.39	15,000.00	2,478	180,000	122,923.57	150,000	27,076
R&M - Water Distribution	42,242.80	40,000.00	(2,243)	480,000	410,570.19	400,000	(10,570)
R&M - Wastewater Collection	29,736.40	25,000.00	(4,736)	300,000	228,795.95	250,000	21,204
R&M - Storm Water Collection	0.00	5,000.00	5,000	60,000	0.00	50,000	50,000
R&M - General	0.00	0.00	0	0	0.00	0	0
Atascocita Central Plant	39,229.20	38,670.00	(559)	409,040	337,542.08	331,700	(5,842)
Purchased Sewer Service "B"	20,675.91	20,676.00	0	248,111	206,759.10	206,760	1
Purchased Sewer Service "C"	18,553.29	17,994.00	(559)	215,929	182,174.82	179,940	(2,235)
Major Repairs / Adjustments	0.00	0.00	0	-55,000	-51,391.84	(55,000)	(3,608)
R&M - Shared Lift Stations **	0.00	3,100.00	3,100	37,200	12,304.21	31,000	18,696
Laboratory Fees	484.00	600.00	116	7,200	6,297.50	6,000	(298)
Chemicals	8,358.41	3,500.00	(4,858)	42,000	58,627.92	35,000	(23,628)
Permits & Assessments	0.00	0.00	0	13,400	13,727.93	13,400	(328)
WHCRWA	111,109.55	90,000.00	(21,110)	1,350,000	1,344,504.95	1,117,000	(227,505)
Utilities	10,937.24	9,700.00	(1,237)	124,400	110,610.35	105,000	(5,610)
Office Expense, Postage	5,489.80	4,000.00	(1,490)	50,500	47,801.36	41,500	(6,301)
District Communications	0.00	0.00	0	780	750.00	0	(750)
Drainage Channel Maint(Stuckey's) Miscellaneous	371.24	6,500.00	6,129	78,000 0	65,897.77	65,000 0	(898)
Miscellaneous	7,315.00	0.00	(7,315)	U	14,465.00	U	(14,465)
NON-OPERATING	195,075.50	299,000	103,925	3,099,500	1,616,706	2,561,500	1,232,177
Cost of Taps and Inspections	1,659.20	21,500.00	19,841	58,000	11,390.21	75,000	63,610
Major Projects	129,476.25	250,000.00	120,524	2,661,000	1,226,086.54	2,161,000	1,222,297
Waterline Replacement Ph. 2	0.00	0.00	0	190,000	198,848.44	190,000	(8,848)
Waterline Replacement Ph. 3	127,275.00	250,000.00	122,725	2,050,000	397,924.35	1,550,000	1,152,076
Kings River Drainage Improvements	0.00	0.00	0	40,000	62,004.00	40,000	(22,004)
San. Swr. Repair (Pine Green Lane)	2,201.25	0.00	(2,201)	120,000	2,201.25	120,000	117,799
Point Hole 2 Drainage Channel Repair	0.00	0.00	0	85,000	101,725.05	85,000	(16,725)
Lift Station No. 1 Driveway	0.00	0.00	0	45,000	173,401.75	45,000	(128,402)
Lift Station Nos. 2 & 3 Rehab	0.00	0.00	0	0	103,886.87	0	(103,887)
Water Plant Rehabilitation	0.00	0.00	0	ō	0.00	ō	0
FM 1960 Utility Relocation	0.00	0.00	0	0	32,824.83	0	(32,825)
Smart Meters	0.00	0.00	0	131,000	153,270.00	131,000	(22,270)
Point Holes 8 and 9 Drain, Imp	0.00	0.00	Ō	0	0	0	Ó
Engineering on Major Projects	63,940.05	27,500.00	(36,440)	380,500	379,229.40	325,500	(53,729)
Waterline Replacement Ph. 2	0.00	0.00	0	. 0	1,500.00	. 0	(1,500)
Waterline Replacement Ph. 3	13,500.00	7,500.00	(6,000)	77,500	31,098.55	62,500	31,401
Waterline Replacement Ph. 4	42,201.05	20,000.00		230,000	208,311.05	190,000	(18,311)
Kings River Drainage Improvements	0.00	0.00	0	11,000	22,699.59	11,000	(11,700)
San. Swr. Repair (Pine Green Lane)	2,996.86	0.00	(2,997)	25,000	31,343.42	25,000	(6,343)
Point Hole 2 Drainage Channel Repair	0.00	0.00		17,000	39,502.85	17,000	(22,503)
Lift Station No. 1 Driveway	5,242.14	0.00		20,000	35,159.18	20,000	(15,159)
Lift Station Nos. 2 & 3 Rehab	0.00	0.00		, O	0.00	. 0	Ó
Water Plant Rehabilitation	0.00	0.00		0	0.00	0	0
FM 1960 Utility Relocation	0.00	0.00		0	9,614.76	0	(9,615)
Legal-FM 1960 Utility Reloc	0.00	0.00	0	0	0.00	0	0
•	•						
TOTAL EXPENDITURES	494,482.62	569,820.00	75,337	6,651,167	4,844,601.90	5,521,987	964,769

HARRIS COUNTY M.U.D. # 132
Total Actuals for year end 5/31/2023
Recap of Revenues and Expenditures

Cash Report Balance Customer Deposits On File Operating Reserve Capital Projects Reserve Debt Service Reserve Net Funds Available	Deposits Received Deposits Refunded TxDOT Reimbursement Prior mo corr to wtr rev Ending Cash Report Balance	Beginning Balance SURPLUS OR (DEFICIT)	TOTAL REVENUES TOTAL EXPENDITURES	Non-Operating Revenue Taps & Inspections Interest Income Miscellaneous	Operating Revenue Water Revenue Sewer Revenue Surface Water Conversion Shared Lift Station (#1) Penalty & Interest Maintenance Taxes Strategic Partnership Rev Miscellaneous
8,556,513 213,707 2,000,000 4,000,000 0 2,342,806	1,310 (1,275) 0 (40,248) 8,556,513	8,575,752 <b>20,975</b>	406,793 385,818	13,280 2,641 10,639 0	Actuals June 393,512 38,736 55,530 105,353 0 6,667 0 187,228
8,380,180 213,162 2,000,000 4,000,000 0 2,167,018	2,488 0 0 0 0 8,380,180	8,556,513 ( <b>178,821</b> )	527,386 706,207	3,508 2,925 583.18	Actuals July 523,877 107,207 59,981 155,129 11,529 6,255 20,000 163,777 0
8,426,642 214,801 2,000,000 4,000,000 0 2,211,841	3,475 (961) 0 0 8,426,642	8,380,180 <b>43,948</b>	447,056 403,108	12,422 2,407 10,015	Actuals August 434,634 69,030 56,502 135,376 612 8,053 0 165,060 0
8,297,955 214,801 2,000,000 4,000,000 0 2,083,153	13,717 0 0 0 0 8,297,955	8,426,642 ( <b>142,405</b> )	426,743 569,148	14,600 2,380 12,220	Actuals September 412,142 51,062 52,674 107,760 10,436 5,119 0 185,092
8,582,820 223,758 2,000,000 4,000,000 0 2,359,062	1,070 (475) 0 0 8,582,820	8,297,955 <b>284,270</b>	467,789 183,518	15,957 2,595 13,362 0	Actuals October 451,832 81,189 60,951 124,842 8,858 3,955 15,000 157,038
8,472,005 211,788 2,000,000 4,000,000 0 2,260,217	865 (12,825) 0 0 0 8,472,005	8,582,820 <b>-98,855</b>	337,028 435,883	20,236 2,307 17,930 0	Actuals November   316,792   (34,014)   52,588   115,332   32,063   4,040   0   146,782   0
8,492,181 212,108 2,000,000 4,000,000 0 2,280,073	1,475 (335) 0 0 0 8,492,181	8,472,005 <b>19,03</b> 6	624,554 605,518	26,543 2,548 23,995	Actuals December 598,011 82,489 51,082 95,651 0 8,051 40,000 320,738
8,398,829 213,138 2,000,000 4,000,000 0 2,185,692	1,425 0 0 0 0 8,398,829	8,492,181 ( <b>94,777</b> )	458,195 552,972	51,051 2,630 48,421,	Actuals January 407,144 70,336 51,330 78,566 2,502 4,409 200,000 0
8,465,957 211,997 2,000,000 4,000,000 0 2,253,960	3,020 (2,960) 0 0 0 8,465,957	8,398,829 <b>67,068</b>	575,016 507,948	2,193 1,890 303 0	Actuals February 572,823 48,298 40,848 58,620 61,793 4,041 205,000 154,223 0
8,496,275 212,692 2,000,000 4,000,000 0 2,283,583	790 (175) 0 0 8,496,275	8,465,957 <b>29,703</b>	524,185 494,483	28,087 2,875 25,211 0	Actuals March 496,099 68,312 63,925 90,310 27,699 836 30,000 215,016 0
8,496,275 227,085 2,000,000 4,000,000 0 2,269,190	0 0 0 0 0 8,496,275	8,496,275 0	0 0	0000	Actuals April 0 0 0 0 0 0 0 0 0 0 0 0 0 0 0 0 0 0 0
8,496,275 227,085 2,000,000 4,000,000 0 2,269,190	0 0 0 0 0 8,496,275	8,496,275 0	0 0	000	Forecast May 0 0 0 0 0 0 0 0 0 0 0 0 0 0 0 0 0 0 0
8,496,275 227,085 2,000,000 4,000,000 0 2,269,190	29,635 (19,006) 0 -40,248 8,496,275	8,575,752 <b>(49,858)</b>	4,794,744 4,844,602	187,878 25,199 162,679	Total Actuals 4,606,866 582,646 545,412 1,066,940 155,491 51,426 510,000 1,694,952 0

Miscellaneous* 0 0	Drainage Channel Maintenenace 24,174 10,175 2,300	0 0	Office Expense, Postage 5,432 3,859 5,191	10,660 10,584	129,182 170,267	0	3,385			Major Repairs / Adjustments 0 0	19,746	20,676 20,676	Atascocita Central Plant 38,962 40,422 38,356	0	R&M - Storm Water Collection 0 0	R&M - Wastewater Collection 25,008 18,943 14,856	\$ 58,263 39,818	6,272			Operator Fees - Special 0 0		13,029 11,830	ng Fees 2,000 2,070		0 14,500	33,759 31,707	DISTRICT CONSULTANTS 56,607 67,250 34,198	Insurance & Bonds 0 0	Wembership Dues 0	Registration	200	100 (104)	783 783	600 000	CIGITAC MANAGEMENT
0 4,6/5					<b>N</b> 1		2 4,102		w	0			6 38,408		0	6 21,241				4	c	0 11,950			7,455			8 39,824	c		o c			) ) )		
c	o c	0	ω	216		0	2,661		0	(51,392)	18,062		(12,654)			13,817	55,735	6,937	76,489	70,591	c	7, 101			10,837		8,083	33,801	c	o c	004	) ) (	(10)	(104)	900	
C	1,010	2020	3,681	11,629	149,410	7,308	7,629	374	c	· c	17,894	20,676	38,570	c		20,843	14,508	7,608	42,959	263,175	c	1,00	11,001	2,000	7,885	! ??	8,215	29,901	44,864	2	000	° c	(00)	(80)	1 050	
2,4/5	275	o 1 0	4,216	20,478	192,988	0	5,134	1,136		· c	18,511	20,676	39,187		o C	22,170	48,605	16,025	86,799	353,229	c	- - - -	11,44	3,300	7,148	1	11,374	33,263	c	o 6	<b>&gt;</b> c	<b>.</b>	0	598	750	
c	),4 <del>44</del> ,	7 4 40	2,319	221	0	6,420	3,821	3/4	)	o C	17,707	20,676	38,377	i l c	o c	24,566	15,291	12,136	51,992	110,962	c	1,100	11 106	1 1 000	3,379	F 270	13,610	32,695	c	500	750	ა ეგ ე	ĵ.	(215)	1 950	
c	0,700	750	9,505	11,897	174,393	0	2,922	3/4	)	o <b>c</b>	900,81	20,676	38,685	)	o c	3/,61/	17,095	12,060	66,772	316,049	c	74+,11	11,421	44 437	o,490 3 700	2	9,575	30,193	c	> 0	0,007	3 067 0	) O (	(146)	1.650	1
																				267,796									c							
c	<b>&gt;</b> C	o c	0	0	0	0	· c	o c	o c	o c	o c	o c	o c	o c	o c	o c	o c	o c	o C	0	c	، د	<b>.</b>	<b>)</b>	<b>.</b>	o c	0	0	c	<b>5</b> (	0 (	<b>5</b> (	0	0	0	•
c	<b>&gt;</b>	o 0	0	0	0	0	o 0	o C	s C	s C	s c	o C	o e	, c	s c	o C	o c	o C	0 0	0	c	<b>5</b> (	o c	<b>5</b> (	2 0	o c	o 0	0	c	<b>&gt;</b> (	o (	<b>5</b> (	0	0	0	•
0	14 465	65 898	47,807	110,610	1,344,505	13,728	58,528	0,290	2,304	40.004	102,175	400,709	337,342	3	<b>-</b>	067,027	30,500	122,924	/62,290	2,774,819		0	118,204	118/204	24 008	75 747	149,798	386,256	77,007	44 864	750	8 285	0	1,221	11,700	140,00

May 18, 2022

TOTAL EXPENDITURES EXPENDITURES NON-OPERATING Engineering on Major Projects Vlajor Projects Cost of Taps and Inspections Waterline Replacement Ph. 2
Waterline Replacement Ph. 3 Point Holes 8 and 9 Drain. Imp \_egal-FM 1960 Utility Reloc M 1960 Utility Relocation Water Plant Rehabilitation ift Station Nos. 2 & 3 Rehab \_ift Station No. 1 Driveway oint Hole 2 Drainage Channel R San. Swr. Repair (Pine Green Lar Kings River Drainage Improveme Waterline Replacement Ph. 4 Waterline Replacement Ph. 3 Waterline Replacement Ph. 2 Smart Meters FM 1960 Utility Relocation Water Plant Rehabilitation \_ift Station Nos. 2 & 3 Rehab ift Station No. 1 Driveway <sup>o</sup>oint Hole 2 Drainage Channel R San. Swr. Repair (Pine Green Lar Kings River Drainage Improveme 385,818 Actuals June 17,397 1,919 2,52 2,859 5,080 Actuals 706,207 297,655 311,844 103,887 193,769 P. W. Control July 3,418 August 403,108 Actuals 23,750 37,620 3,359 1,500 3,081 September Actuals 569,148 46,750 67,453 99,949 30,385 5,935 1,500 October Actuals 183,518 42,024 35,096 77,900 28,000 32,825 4,158 5,494 2,271 November Actuals 435,883 20,360 32,849 62,004 96,113 2,446 1,500 December Actuals 605,518 160,508 217,677 55,248 66,495 1,976 148,693 362,897 January Actuals 552,972 404,746 101,606 41,702 13,500 9,162 February Actuals 507,948 142,985 121,956 157,136 13,901 8,550 6,064 127,275 129,476 195,076 March Actuals 494,483 13,500 42,201 63,940 *0* 2,997 Actuals April Forecas 4,844,602 1,226,087 Actuals Total 1,616,706 379,229 198,848 397,924 62,004 1,500 31,099 208,311 22,700 31,343 101,725 153,270 39,503 173,402 2,201

**Breakout of Expenditures** 

HARRIS COUNTY M.U.D. # 132
Total Actuals for year end 5/31/2023

#### HC MUD 132 - City of Houston SPA Revenue

2013-2014	\$1,474,848.66
2014-2015	\$1,371,303.15
2015-2016	\$1,662,643.30
2016-2017	\$1,689,937.27
2017-2018	\$1,789,328.31
2018-2019	\$1,744,214.82

2019-2020	2020-2021
-----------	-----------

Report date	Chck date	SPA date	<u>Amount</u>	Report date	Chck date	SPA date	<u>Amount</u>
7/18/2019	6/7/19	Mar 2019	152,017.84	7/16/2020	7/10/20	Mar 2020	147,691.11
8/15/2019	7/15/19	Apr 2019	139,490.52	8/20/2020	7/10/20	Apr 2020	122,005.57
9/19/2019	8/8/19	May 2019	138,741.56	9/17/2020	8/7/20	May 2020	148,029.99
10/17/2019	9/16/19	June 2019	161,104.01	10/15/2020	9/10/20	Jun 2020	169,937.67
11/21/2019	10/10/19	July 2019	136,418.68	11/19/2020	10/14/20	Jul 2020	138,251.12
12/19/2019	11/13/19	Aug 2019	133,792.89	12/17/2020	11/6/20	Aug 2020	138,697.72
1/16/2020	_12/6/19	Sep 2019	155,461.86	1/21/2021	12/7/20	Sept 2020	164,238.83
2/20/2020	1/13/20	Oct 2019	137,557.60	2/18/2021	1/8/21	Oct 2020	141,481.17
3/19/2020	2/7/20	Nov 2019	149,539.09	3/18/2021	2/5/21	Nov 2020	147,791.40
4/16/2020	3/7/20	Dec 2019	205,115.59	4/15/2021	3/5/21	Dec 2020	205,706.02
5/21/2020	4/14/20	Jań 2020	125,736.55	5/20/2021	4/8/21	Jan 2021	130,554.68
6/18/2020	5/8/20	Feb 2020	113,811.76	6/16/2021	5/7/21	Feb 2021	128,503.35
	Total	. •	\$1,748,787.95		Total		\$1,782,888.63

2021-2022				2022-2023			
Report date	Chck date	SPA date	<u>Amount</u>	Report date	Chck date	SPA date	<u>Amount</u>
7/15/2021	6/8/21	Mar 2021	211,645.44	7/21/2022	6/21/22	Mar 2022	187,227.61
8/19/2021	7/12/21	Apr 2021	149,631.07	8/18/2022	7/25/22	Apr 2022	163,776.77
9/16/2021	8/9/21	May 2021	165,594.24	9/15/2022	8/16/22	May 2022	165,059.90
10/21/2021	9/9/21	Jun 2021	192,436.73	10/20/2022	9/20/22	Jun 2022	185,091.56
11/18/2021	10/11/21	Jul 2021	158,767.15	11/17/2022	10/17/22	Jul 2022	157,038.12
12/16/2021	11/3/21	Aug 2021	154,121.05	12/15/2022	11/21/22	Aug 2022	146,781.64
1/20/2022	12/9/21	Sept 2021	185,353.35	1/19/2023	12/21/22	Sep 2022	174,062.53
2/17/2022	1/7/22	Oct 2021	146,207.46	1/19/2023	1/13/23	Oct 2022	146,675.28
3/17/2022	2/9/22	Nov 2021	169,434.08	3/16/2023	2/14/23	Nov 2022	154,223.00
3/17/2022	3/8/22	Dec 2021	223,561.46	4/20/2023	3/21/23	Dec 2022	215,015.95
4/21/2022	4/7/22	Jan 2022	136,107.46				
6/16/2022	5/27/22	Feb 2022	140,032.35				
	Total	•	\$2,032,891.84		Total		\$1,694,952.36

Total Collected \$16,991,796.29



₩ater District Bookkeeping

4/20/2023

Billing MARCH 2023

#### HÅRRIS COUNTY MUNICIPAL UTILITY DISTRICT # 132

#### PRORATA SHARE OF COSTS FOR 8411 FM 1960 E LIFT STATION #1

Billing for invoices p	paid through cash reports for:	HC #132	HC #151	HC #153	Total	
MARCH 2023	•					
End of Fiscal Year	5/31/23	2,058	380	1,292	3,729	Connections
		55.18%	10.18%	34.64%	100.00%	
	<u>utilities</u>					CK#
1/25-2/23/23	Hudson Energy @8411 FM1960E	1,523.78	281.12	956.58	2,761.48	1460
	Hudson Energy @8411 FM1960E	0.00	0.00	0.00	0.00	
2/23-3/24/23	CenterPoint @8411 FM1960E 6989363-4	22.24	4.10	13.96	40.30	1459
	CenterPoint @8411 FM1960E 6989363-4	0.00	0.00	0.00	0.00	
	<u>OPERATIONS</u>					
MAR	Repairs and Maintenance LS1/ST	7,742.89	1,428.46	4,860.70	14,032.05	1468
	Repairs and Maintenance LS1/ST	0.00	0.00	0.00	0.00	
	Mowing LS1 Stuckeys inv	0.00	0.00	0.00	0.00	
	LIFT STATION 1 SITE IMPR PROJECT					
	Ninyo & Moore	0.00	0.00	0.00	0.00	
	C3 Constructors	0.00	0.00	0.00	0.00	
2230403	BGE Inc - Engineering	1,991.33	367.37	1,250.08	3,608.79	1470
3230046	BGE Inc - Engineering	901.28	166.28	565.79	1,633.35	1470
		0.00	0.00	0.00	0.00	ı
	CURRENT BALANCE DUE	12,181.52	2,247.33	7,647.12	22,075.97	<del>;</del> =
	PRIOR BALANCE DUE		0.00	0.00		
	TOTAL BALANCE DUE		2,247.33	7,647.12		

Please make your check payable to: Harris County MUD #132 c/o Myrtle Cruz, Inc 3401 Louisiana Street Ste 400 Houston, TX 77002-9552

If you have any questions, please don't hesitate to call or email: Karrie Kay, bookkeeper for the district 713-759-1368 x125 karrie kay@mcruz.com

HC MUD 132 TexStar Logic Rate Sheet

LOGIC.ORG							
Report date	Rate	Net.Asset.Value.	Interest	<u>Deposits</u>	<u>Withdrawals</u>	Account Balance	Market Balance
2016 AVG/Total	0.6951	1.000280	\$0.00	\$2,157,027.62	-\$377,981.89	\$1,779,045.73	\$1,779,492.27
2017 AVG/Total	1.1643	1.020593	\$0.00	\$1,544,156.21	\$0.00	\$3,323,201.94	\$3,908,750.12
2018 AVG/Total	2.0575	1.275583	\$0.00	\$2,303,394.52	\$0.00	\$5,626,596.46	\$7,314,575.40
2019 AVG/Total	2.3387	1.150061	\$0.00	\$1,149,687.06	\$1,546,381.64	\$8,322,665.16	\$8,323,214.46
2020 AVG/Total	0.7475	1.000779	\$0.00	\$569,625.62	-\$2,524,678.87	\$6,367,611.91	\$6,369,719.59
2021 AVG/Total	0.0570	1.000075	\$0.00	\$3,883.21	-\$1,260,000.00	\$5,111,495.12	\$5,111,878.48
Current Year							
1/31/2022	0.0875	0.999688	\$341.14	\$460,720.00	\$0.00	\$5,572,556.26	\$5,570,817.62
2/28/2022	0.1080	0.999131	\$406.84	\$190,000.00	-\$225,000.00	\$5,537,963.10	\$5,533,150.61
3/31/2022	0.2493	0.999587	\$469.84	\$25,000.00	\$0.00	\$5,563,432.94	\$5,561,135.24
4/30/2022	0.4195	0.999481	\$1,183.01	\$10,000.00	\$0.00	\$5,574,615.95	\$5,571,722.72
5/31/2022	0.8113	0.999515	\$1,920.16	\$0.00	\$0,00	\$5,576,536.11	\$5,573,831.49
6/30/2022	1.1797	- 0.999335	\$9,253.35	\$242,653.94	\$0.00	\$5,828,443.40	\$5,824,567.49
7/31/2022	1.6538	0.999566	\$0.00	\$20,000.00	\$0.00	\$5,848,443.40	\$5,845,905.18
8/31/2022	2.1619	0.999736	\$8,094.63	\$250,606.96	\$0.00	\$6,107,144.99	\$6,105,532.70
9/30/2022	2.4756	0.999660	\$10,842.47	\$0.00	\$0.00	\$6,117,987.46	\$6,115,907.34
10/31/2022	3.1167	0.999686	\$12,448.75	\$15,000.00	\$0.00	\$6,145,436.21	\$6,143,506.54
11/20/2022	3.9291	1.000007	\$16,227.56	\$0.00	\$0.00	\$6,161,663.77	\$6,161,706.90
12/31/2022	4.3336	0.999948	\$19,884.89	\$293,363.71	\$0.00	\$6,474,912.37	\$6,474,575.67
1/31/2023	4.5538	1.000115	\$48,017.52	\$200,000.00	\$0.00	\$6,722,929.89	\$6,723,703.03
2/28/2023	4.7387	1.000222	\$0.00	\$205,000.00	\$0.00	\$6,927,929.89	\$6,929,467.89
3/31/2023	4.8163	0.999851	\$24,794.96	\$30,000.00	\$0.00	\$6,982,724.85	\$6,981,684.42

# INVESTMENT REPORT, AUTHORIZATION AND REVIEW

		2	/ESTMENT	REPORT, AUTHO	INVESTMENT REPORT, AUTHORIZATION AND REVIEW	(EVIEW			
Report for Harris County MUD #132		Prepared for the reporting period ("Period") from	reporting per	iod ("Period") fro	3	3/1/2023	ť	3/31/2023	
AAAm									
Investment Pools	Rate	Beginni	Beginning Value for Period	Period	Gain (Loss) to	Deposits or		Ending Value for Period	
fund		Book	N.A.V.	Market	Market Value	(Withdrawals)	Book	N.A.V.	Market
OP Logic (TexStar)	4.8163%	6,927,929.89	1.00022	6,929,467.89	0.00	54,794.96	6,982,724.85	0.999851	6,981,684.42
	4.8163%	6,927,929.89		6,929,467.89	0.00	54,794.96	6,982,724.85		6,981,684.42
Certificates of Deposits		Purchase	Term in	Begin Value	Interest accrued	Deposits or	Ending Value	Date of	Date of
fund		Value	Days	for Period	this period	(Withdrawals)	for Period	Purchase	Maturity
OA Veritex Bank	3.10%	240,000.00	365	243,934.03	631.89	0.00	244,565.92	8/20/2022	8/20/2023
	2.50%	225,340.52	365	228,010.65	478.46	0.00	228,489.11	9/9/2022	9/9/2023
OA Wallis State Bank	0.12%	240,600.63	365	240,883.81	5.54	(240,889.35)	0.00	3/8/2022	3/8/2023
OA Wallis State Bank	4.65%	230,000.00	366	0.00	703.23	230,000.00	230,703.23	3/8/2023	3/8/2024
OA Lone Star Capital Bank	4.55%	240,000.00	365	241,914.74	930.03	0.00		12/27/2022	12/27/2023
OA Independent Bank	4.25%	240,000.00	365	241,509.04	868.88	0.00	242,377.92	1/6/2023	1/6/2024
	3.6119%	1,415,941.15	366	1,196,252.27	3,618.04	(10,889.35)	1,188,980.96		240
total investments	4.6425%	8,343,871.04	366	8,125,720.16	3,618.04	43,905.61	8,171,705.81	wam:	36
Compliance Statement.	The investmer	າts (reported on abo	ve) for the Pe	riod are in compliar	nce with the investme	The investments (reported on above) for the Period are in compliance with the investment strategy expressed			12-
	in the District's	in the District's Investment Policy and the Public Funds Investment Act.	and the Public	c Funds Investment	Act.				
Review.	This report and	d the District's Inves	stment Policy	are submitted to the	e Board for its review	This report and the District's Investment Policy are submitted to the Board for its review and to make any changes	ges		
	thereto as dete	ermined by the boar	id to be neces	saly and prodent it	thereto as determined by the board to be necessary and prodent for the management of position rainos	District lands.			
							/		

Myrtle Cruz, Inc. Vinvest.xls version 2.4

(please sign & date)
Mary Jarmon - Recent PFIA Training Date: 10/20/21

Bookkeeper (Myrtle Cruz, Ind.) Karrie Kay

Signatures.

## CENTRAL BANK - PUBLIC FUNDS DEPOSIT COLLATERAL REPORT DISTRICTS WITH COLLATERAL PLEDGED

Effective Date: 03/31/2023

Accounts Through: 03/30/2023 7:00 PM

Forecasting Through:

ICS Accounts Through: 03/30/2023 7:00 PM

#### **HARRIS CO MUD 132**

Tax ID: 746246462

FHLB Pledge Code: 20158

1st Consultant: MCI

2nd Consultant:

LOQ

**DEPOSITS** 

Acct No	Funds Type (	Class	Balance	Interest	Total	Current Month Average	Prior Month Average	ICS Acct No	ICS Balance
Demand 3 6009166	Deposits PF/CKG DDA 06012021	65	\$1,131,385.81	\$0.00	\$1,131,385.81	\$1,072,792.52	\$1,219,872.68	776009166	\$0.00
Subtotal De	emand Depos	sits	\$1,131,385.81	\$0.00	\$1,131,385.81	\$1,072,792.52	\$1,219,872.68		\$0.00
Total Der	posits		\$1,131,385.81	\$0.00	\$1,131,385.81	\$1,072,792.52	\$1,219,872.68		\$0.00

SECURITIE	5				Date	Units	Market
Safekeeping CH FHLB-D	Agency LOC HCMUD230	CUSIP 10017098 413876NH2	Pool No. LOC117098 HC230	<b>Maturity</b> 04/05/2023 09/01/2026	Pledged 03/07/2023 03/10/2023	Pledged 900,000 5,500	<b>Value</b> \$900,000.00 \$5,283.28
FHLB-D FHLB-D	KFRED USTREASU RY	3137F82N2 91282CDQI	K122 A2 US1	11/25/2030 12/31/2026	03/23/2023 12/05/2022	123,000 23,000	\$102,356.91 \$21,180.22
Total Securit	ies Pledged			•		1,051,500	\$1,028,820.40

DEPOSIT COLLATERAL CALCUL	ATION		
	Account Balances	FDIC Insurance	Collateral Required
Subtotal Demand Deposits:	\$1,131,385.81	\$250,000.00	\$881,385.81
Subtotal Time/Svgs/MMA:	\$0.00	\$0.00	· \$0.00
Subtotal Bond Fund Deposits:	\$0.00	\$0.00	\$0.00
TOTALS:	\$1,131,385.81	\$250,000.00	\$881,385.81

DEPOSIT COLL	ATERAL POSITION			
	Deposits Requiring Collateral	Securities Pledged	Excess Collateral	% Pledged
At 100 %	* *	\$1,028,820.40	\$147,434.59	117%
At 105 %	\$925,455.10	\$1,028,820.40	\$103,365.30	111%



# **HOLDINGS BY THIRD PARTY**

STATEMENT OF ACCOUNT WITH:

Federal Home Loan Bank of Dallas 8500 Freeport Parkway South Suite 100 Irving, TX - 75063-2547

FHFA ID: 15662

Harris County MUD 132

Piedge Code: 20158

Stmt As Of: 03/31/2023

Date Priced: 03/31/2023

GUSIP	ં વેડામ ભારતમાં છેલા 💎	PEUED PAIC	Pin	Gunent Face	7.11	Maltrity Date	ivarke (Value
3137F82N2	FEDERAL HOME LN MTG CORP	03/23/2023	123,000	. 123,000.00	1.52	11/25/2030	101,418.83
413876NH2	HARRIS CNTY TEX MUN UTIL DIST NO	03/10/2023	5,500	5,500.00	2.00	09/01/2026	5,293.20
91282CDQ1	UNITED STATES TREASURY NOTE/BOND	12/05/2022	23,000	23,000.00	1.25	12/31/2026	20,991.18
			Current Face Total:	151,500.00		Market Value Total:	127,703.21

Effective Date: 02/28/2023

Accounts Through: 02/28/2023 7:00 PM

Forecasting Through:

ICS Accounts Through: 02/28/2023 7:00 PM

# **HARRIS CO MUD 132**

Tax ID: 746246462

FHLB Pledge Code: 20158

1st Consultant: MCI

2nd Consultant:

PLANCE rior

n	EP	O	S	Г	T	2
v	1	$\mathbf{v}$	u			v

Acct No	Funds Type Class	Balance	Interest	Total	Current Month Average	Prior Month Average	ICS Acct No	ICS Balance
<b>Demand I</b> 6009166	Deposits PF/CKG 65 DDA 06012021	\$1,239,960.00	\$0.00	\$1,239,960.00 ··	\$1,219,872.68	\$1,211,220.87	· 776009166 ·	\$56,290.34
Subtotal De	mand Deposits	\$1,239,960.00	\$0.00	\$1,239,960.00	\$1,219,872.68	\$1,211,220.87		\$56,290.34
Total Dep	oosits	\$1,239,960.00	\$0.00	\$1,239,960.00	\$1,219,872.68	\$1,211,220.87		\$56,290.34

SECURITIE	S				Date	Units	Market	
Safekeeping CH	Agency LOC	CUSIP 10015518-1	Pool No. LOC115518-	<b>Maturity</b> 03/07/2023	Pledged 02/07/2023	Pledged 1,038,000	<b>Value</b> \$1,038,000.00	
FHLB-D	USTREASU RY	91282CDQ1	US1	12/31/2026	12/05/2022	23,000	\$20,629.89	
Total Securities Pledged 1,061,000 \$1,058,629.89								

DEPOSIT COLLATERAL CALCULAT	TIPOGIT	COLL	ATTR.	AT.	CAL	CIT.	ATION
-----------------------------	---------	------	-------	-----	-----	------	-------

TOTALS:	\$1,239,960.00	\$250,000.00	\$989,960.00
Subtotal Demand Deposits: Subtotal Time/Svgs/MMA: Subtotal Bond Fund Deposits:	Account Balances \$1,239,960.00 \$0.00 \$0.00	<b>FDIC Insurance</b> \$250,000.00 \$0.00 \$0.00	Collateral Required \$989,960.00 \$0.00

## DEPOSIT COLLATERAL POSITION

	Deposits Requiring Collateral	Securities Pledged	Excess Collateral	% Pledged
At 100 %		\$1,058,629.89	\$68,669.89	107%
At 105 %	mr nnn 460 00	\$1,058,629.89	\$19,171.89	102%



# HOLDINGS BY THIRD PARTY

STATEMENT OF ACCOUNT WITH:

Federal Home Loan Bank of Dalias 8500 Freeport Parkway South Suite 100 Irving, TX - 75063-2547

FHFA ID: 15662

Harris County MUD 132

Pledge Code: 20158

Stmt As Of: 02/28/2023

Date Priced: 02/28/2023

GISP	ssue Description	Plenige Par Date Par	Gurrent Fare	Rate Valuaty Date	Marke Value
91282CDQ1	UNITED STATES TREASURY NOTE/BOND	: 12/05/2022 : 23,000	; 23,000.00	1.25 . 12/31/2026	20,507.72
		Current Face Tot	23,000.00	Market Value Total:	20,507.72





Harris County MUD 132
Operations Report for the month of
March
4/20/2023

Allen Jenkins Senior Account Manager

# **Executive Summary**

# **Previous Meeting Action Item Status**

Item	Location	Description	Status

# **Current Items Requiring Board Approval**

Request	Location	Description	Est. Cost

# **Compliance Summary**

- Water Distribution -- Monthly Bacteriological Samples were taken throughout the district. All came back compliant (no coliform found; no E. coli found).
- Current Annual Avg. CL2 Res. = 2.28 Mg/l
- Wastewater Collection compliant

## **Operations Summary:**

- Potable Water Production
- Total water Billed for the month 22,650,000
- Total water Pumped for the month 23,570,000
- Accountability 96.6%
- Eye on Water users = 351 / 18% 29 users signed up in February and 4 in March.
- Potable Water Distribution
- Replaced the fire hydrant at 21010 Kings River Point
- Repaired 4 water leaks in the district
- Performed 3 level and sods

- Repaired the Auto dialer at WP # 1
- Cleaned HPT # 1 at WP #1 and Closed HPT # 2 after inspection
- Sanitary Sewer Collection
- Investigated 3 sewer stoppages in the district
- Ordered degreaser to put throughout the district
- Repaired sewer line at 18710 Atasca Oaks
- Cleaned LS # 1 per PM schedule
- Performed six-month PM at LS # 1
- Builder Services / Inspection
- Customer Care
- Delinquent letters mailed 170 on 3/6
- Delinquent Tags Hung 49 on 3/21
- Disconnects for non-Payment 16 on 3/27
- There are no accounts for Consideration to write offs this month.
- There are 4 accounts for Consideration to send to Collections this month Totaling \$2,656.20



2002 West Grand Parkway North Suite 100 Katy, Texas 77449 281.578.4200

February 27, 2023

Board of Directors Harris County MUD #132

# Annual Administrator's Report on Identity Theft Prevention and Protection

In compliance with the District's Red Flag rules and the Federal Trade Commission, Inframark, the Program Administrator, is submitting this annual Red Flag Rules report.

- 2022 Incidents: From January 2022 to January 2023, there was no activity indicative of identity theft through questionable documentation, phone conversations, payment activity, account activity, or employee activity.
- **Compliance:** Inframark has maintained all customer information in compliance set forth through the District's program.
- Training: Procedures followed by Customer Service Representatives regarding proper handling and verification of customer information are in accordance with the District's policy. New hires are trained on the program requirements,
- Red Flag Incidents: There were no red flag incidents detected or to be reported.
- Suggested Changes: There are no program request changes.



OPERATIONS EXPENSES:			March 2023	8 MONTHS YTD
BASIC OPERATIONS			\$11,082.50	\$92,090.50
POSTAGE, MAILING, COPIES, ETC	· ·•		5,231.70	30,631.53
WATER TAPS NO.	0 RESIDENTIAL, 0	COMMERCIAL	0.00	1,575.00
SEWER TAPS NO.	0 RESIDENTIAL, 0		0.00	50.00
WATER PLANT MAINTENANCE	•		20,880.80	146,063.10
WATER LINE MAINTENANCE			43,101.80	358,088.57
SEWER LINE MAINTENANCE/DRAI	NAGE DITCH		14,999.13	57,730.32
TEMPORARY METER			0.00	0.00
BUILDER LOT INSPECTION			0.00	0.00
LIFT STATION MAINTENANCE			16,021.47	109,662.46
ADMINISTRATIVE			342.66	2,902.66
CREDIT MEMO			0.00	0.00
TOTAL AMOUNT INVOICED			\$111,660.06	\$798,794.14
MAINTENANCE COSTS FOR LIFT S	STATION NUMBER 1		\$14,032.05	\$92,050.73
BUILDER DAMAGES	CURRENT	30-60 DAYS	60-90 DAYS	OVER 90 DY
DOILDEN DAMAGES	OUNTERN	00 00 D/(10	00 30 D/(10	OVER 30 D1
A-1 NDT OILFIELD SERVICES	\$0.00	\$0.00	\$0.00	\$4,139.37
AMERICAN UTILITY COMPANY	\$0.00	\$0.00	\$0.00	\$3,593.23
JOSLIN CONSTRUCTION	\$236.85	\$0.00	\$0.00	\$1,452.32
OSCAR GUZMAN	\$0.00	\$0.00	\$0.00	\$1,793.02
STORM-TEK	\$0.00	\$0.00	\$0.00	\$16,677.51
TACHUS	\$0.00	\$1,577.41	\$0.00	\$103.28
TETRA TECH	\$0.00	\$0.00	\$0.00	\$20,236.06
	ψο.σσ	ψο.σσ	ψο.σσ	Ψ20,200.00
TAP ACTIVITES				
WATER TAP FEES	0 RESIDENTIAL, 0	COMMERCIAL	\$0.00	\$3,000.00
SEWER TAP FEES	0 RESIDENTIAL, 0	COMMERCIAL	0.00	\$300.00
OTHER FEES/TEMP MTR	0 RESIDENTIAL, 0	COMMERCIAL	0.00	\$1,670.00
ASSESSMENT FEES/BUILDER DEF			0.00	\$2,000.00
ENDING NUMBER OF WATER CON	INECTIONS RESIDE	NTIAL		1745
ENDING NUMBER OF WATER CON	INECTIONS COMME	ERCIAL		208
ENDING NUMBER OF SEWER CON	NECTIONS			1860
WATER BILL RECEIVABLES				
30 DAY				\$14,421.94
60 DAY				4,922.00
90 DAY				6,088.69

# **WATER PLANT OPERATIONS:**

	BEGINNING	ENDING	GALLONS	GALLONS
TOTAL WATER PUMPED	2/25/2023	3/23/2023	23,570,000	268,560,000
AMOUNT FLUSHED & WATER BREA	127,700	11,325,750		
AMOUNT BILLED			22,650,000	243,312,000
ESTIMATED INTERCONNECTION U	SAGE THIS PERIO	D FROM 152	0	0
PERCENT BILLED VS. PUMPED (INCLUDES INTERCONN)			96.64%	94.82%
GALLONS COMMERCIAL, APARTMENTS, IRRIGATION			10,357,000	88,561,000
GALLONS RESIDENTAIL			12,293,000	159,987,000

# HARRIS COUNTY MUNICIPAL UTILITY DISTRICT NO. 132 MAJOR MAINTENANCE SUMMARY March 2023



# **LIFT STATION MAINTENANCE**

1. Performed six-month preventative maintenance at Lift Station 1 on September 23, 2022.

Cost: \$1,524.27

2. Cleaned Lift Station 1 on February 21, 2023 per preventative maintenance schedule.

Cost: \$6,556.53

3. Investigated lift pump 1 tripping at Lift Station 1 on March 18, 2023 and found fault on VFD. Attempted to pull and de-rag pump but the rails were damaged and unable to pull the pump. Monitored the lift station and other pumps took over.

Cost: \$1,374.29



## **SEWER LINE MAINTENANCE**

1. Ordered degreaser for the sewer mains on March 10, 2023.

Cost: \$1,397.87

2. Exposed, removed and replaced damaged section of the sewer line at 18710 Atasca Oaks on March 2, 2023. Backfilled and cleaned the area.

Cost: \$4.888.99

3. Jet the sanitary sewer main at 8902 Shoreview on March 9, 2023 to remove blockage.

Cost: \$1,512.20

4. Jet the sanitary sewer main at 8958 Shoreview on March 14, 2023 to remove blockage.

Cost: \$1,786.54

5. Jet and vactored the sanitary sewer main at 7920 FM 1960 East on December 22, 2022 to remove blockage.

Cost: \$2,335.03



1. Broke out the driveway and hauled off concrete at 20319 Atascocita Shores on April 22, 2022 to access water line for repairs.

Cost: \$3,465.00

2. Emergency repair to 2" water main at 6920 FM 1960 on January 23, 2023.

Cost: \$12,038.40

3. Leveled the area and replaced the sod at 20022 Atasca Villas on February 14, 2023 after repairs.

Cost: \$1,152.20

4. Isolated the damaged water main at 7722 Twelfth Fairway and flushed the line after repairs on February 7, 2023.

Cost: \$1,153.30

5. Exposed, removed and replaced the leaking tap line at 7819 Lake Mist Court on March 2, 2023. Backfilled and cleaned the area.

Cost: \$1,457.34

6. Purchased and replaced the fire hydrant at 21010 Kings River Point on March 13, 2023.

Cost: \$8,195.67

7. Leveled the area and replaced the sod at 7819 Lake Mist Court on March 20, 2023 after repairs.

Cost: \$1,362.25

8. Isolated the water main at 19627 Sweetgum Forest for contractor repairs on March 29, 2023 and turned back on and flushed after repairs were complete.

Cost: \$1,449.80



# WATER PLANT MAINTENANCE

1. Investigated the auto dialer not working at Water Plant 1, pulled the auto dialer and shipped in for repairs and installed a loaner dialer. Pulled the loaner dialer and installed the repaired dialer on February 24, 2023 and placed back in service.

Cost: \$1,397.97

2. Cleaned HPT1 at Water Plant 1 on March 1, 2023.

Cost: \$1,999.25

3. Closed HPT2 at Water Plant 1 on March 7, 2023.

Cost: \$1,074.99

# **ADMINISTRATIVE MAINTENANCE**

1. There are no major maintenance items to report this month.



# HARRIS COUNTY MUNICIPAL UTILITY DISTRICT NO. 132 HISTORICAL MAJOR MAINTENANCE SUMMARY Mar-23

	WATER DI ANT ""	
REPAIR	WATER PLANT #1	
DATE	DESCRIPTION	COST
Jan-15	INSTALLED SECURITY SYSTEM	\$1,680.12
Feb-15	REPAIR LEAK ON PO4 PUMP REPLACED BP3 OVERLOAD RELAY	\$685.36 \$740.74
Jun-15	REPLACED MERCOID SWITCH	\$740.74
Jul-15	REPLACED AIR LINE	\$600.49
Jun-15	INSTALLED WELL LOANER MOTOR	\$1,320.23
Nov-15	REPAIRED WELL 1 WASHED AND CLEANED HPT	\$53,468.64 \$1,007.26
	INSTALLED WIRELESS PHONE SERVICE	\$7,007.26
Feb-16	WIRED IN BOOSTER PUMP 1	\$549.83
Jun-16	INSTALLED ALTITUDE GAUGE	\$591.72
Jun-16	REPLACED 12" CHECK VALVE	\$3,424.14 \$942.36
Aug-16 Sen-16	INSTALL AUTO DIALER LOANER CLEAN GST 1	\$942.36 \$15,892.56
Sep-16	REPAIRED ATS	\$4,949.32
Nov-16	ANNUAL WELL TEST REPAIRED AUTO DIALER	\$550.00
		\$1,615.31
Jan-17	REPLACED SOIL AND SEED	\$1,354.62
Feb-17	REMOVED MANWAY CLEANED THE GST AND HPT	\$546.88 \$2,254.55
Anr-17	REPAIRED BLEACH TANK DISPLAY	\$2,204.00
Apr-17	CONNECTED AIR COMPRESSOR TO HPT	\$1,504.71
Sep-17	REMOVED MANWAY	\$559.50
Oct-17	REPAIRED BLEACH LINE	\$667.10
Aug-17	CLEANED THE GST	\$4,770.49
Oct-17	REINSTALLED MANWAY CLEANED GST AND HPT	\$769.91 \$6.234.49
Sep-17	REPLACED BP CONTACTS & WP2	\$6,234.49 \$6,923.54
Nov-17	REMOVED MANWAY	\$671.69
Oct-17	CLEANED THE GST	\$1,782.73
Sep-17	REPLACED WELL MOTOR	\$42,445.70
Dec-17	REMOVED MANWAY	\$559.82
Dec-17	CLEANED GST 1, HPT 1 AND 3	\$3,054.39
Feb-18	CLEANED WELL CONTACT REPAIRED HOA BP3	\$908.26 \$624.88
	REINSTALLED MANWAY	\$873.74
Apr-18	REPLACED GASKET, REINSTALLED MANWAY	\$1.357.94
Apr-18	REPLACED BATTERIES	\$585.43
May-18	REINSTALLED MANWAY	\$891.83
May-18	REPLACED MANWAY GASKET	\$858.36
Jun-18	REMOVED MANWAY GST 2 CLEANED GST 2	\$836.65 \$5.101.70
	REINSTALLED MANWAY	\$5,101.70
	REPLACED AIR CONDITIONER	\$1,117.29
Aug-18	REPLACED AIR COMPRESSOR BELT	\$2,257,20
Aug-18	REPLACED BP2 PACKING	\$647.68
Nov-18	REPAIRED LEAKING AIR RELEASE VALVE	\$613.61
	REPLACED SOFT START	\$10,621.02
Jan-19	REPLACED AIR RELEASE VALVE REPAIRED WELL MOTOR	\$579.31 \$29,801.20
Jan-19 May-10	REPLACED HOA SWITCH	\$29,801.20
Jun-19	REPLACED BLEACH PUMP	\$2,400.00
Jun-19	REPLACED AC PRESSURE SWITCH	\$1,031.91
Jul-19	INSTALLED BACKUP BLEACH PUMP	\$2,400.00
Aug-19	REPLACED SOIL FROM BLEACH LEAK	\$2,453.95
	ADJUST A/C BELT	\$732.37
Oct-19	CALIBRATE PLC REPLACE A/C BELT	\$2,878.74 \$1,274.35
Oct-19	WELL TESTING	\$1,210.00
Mar-20	REPLACED GENERATOR BATTERIES	\$1,147.01
	REPLACED BP4MOTOR	\$17.385.50
May-20	REPAIRED GENERATOR EXHAUST	\$3,755.30
May-20	PURCHASED BLEACH PUMP ROLLER	\$1,949.24 \$617.11
May-20	SEALED WELL BASE REPAIRED BULK HEAD	\$617.11 \$508.83
Oct-20	BYPASSED CONTROLS AND ADJUSTED SOFT START	\$1,923.82
Mar-21	REPAIR LANSCAPE/SPRINKLER	\$2,725.80
May-21	REPLACED HPT 3 PROBE ENCLOSURE	\$1,263.71
Sep-21	REPLACED A/C PRESSURE SWITCH	\$1,014.23
Oct-21	REPLACED WELL TIMER	\$1,652.09
Oct-21	REPLACED HPT1 AIR LINE REPLACED JACKET HEATER	\$1,344.57 \$1,918.11
Feb-22	INSTALL TEMP AIR LINE TO HPT2	\$1,004,11
May-22	INSTALL TEMP AIR LINE TO HPT2 WELL TESTING PRESSURE WASH AND CLEAN	\$1,430.00 \$3,244.13
May-22	PRESSURE WASH AND CLEAN REPLACED PHASE MONITOR	\$3,244.13 \$1,218.28
Aug-22 Aug-22	REPLACED PHASE MONITOR REPLACED BLEACH TANK METER	\$1,218.28 \$1,660.05
Sep-22	REPAIRED THE GATE	\$3.003.00
Sep-22	REPLACED THE A/C SOLENOID VALVE	\$1,693.16
Oct-22	WELL TESTING	\$660.00
Aug-22	REPLACED AIR LINES	\$3,410.00
	REPAIRED EJECTION PUMP LEAK REPLACED GENERATOR STARTER	\$1,198.02
	REPAIRED THE AUTO DIALER	\$1,563.40 \$1,397.97
	CLEANED HPT1	\$1,397.97
Mar-23	CLOSED HPT2	\$1,074,99
	TOTAL	\$299,841.81

	WATER PLANT #2	
REPAIR DATE	DESCRIPTION	COST
Jan-15 INSTAI	LED SECURITY SYSTEM	\$1,321.60
Jan-15 REPLA	CED HPT PRESSURE SWITCH	\$716.84
Feb-15 REPLA	CE VENT SCREEN ON GST 2	\$523.32
Apr-15 TIGHT	ENED WELL PHASE CONNECTIONS	\$566.71 \$1.287.40
lun-15 REDLA	CED BOOSTER PLIMP 2 RREAKER	\$5,977.91
Aug. 15 PEPI A	CED BOOSTER FOWF 2 BREAKER	\$32 302 60
Sep-15 REMO	CED WELL MOTOR /ED MANWAY	\$538.68
Oct-15 REPAI	RED WELL METER	\$4,364.80
Oct-15 CLEAN		\$815.38
New 15 DEDLA	RED BOOSTER PUMP MOTOR 1 CED GENERATOR TRANSFER SWITCH	\$4,199.53 \$18,063.27
Anr-16 PEPI A	CED OVERLOAD BLOCK	\$1,039.57
Nov-16 ANNU/	AL WELL TEST	\$550.00
Nov-16 PULLE	D BOOSTER PUMP MOTOR 3	\$517.22
Dec-16 DEWIR	ED AND WIRED BP MOTOR 3	\$1,493.68
	RED BP MOTOR 3	\$5,696.21
	CED HPT PROBES	\$967.58
Jan-17 PULLE	D BP2 MOTOR FALLED BP MOTOR 1	\$1,196.50 \$3,631.57
Mov 17 INDEC	TIGATED GENERATOR TRANSFER	\$5,631.57
Aug-17 CHECK	ED IN WATER PLANT 1 AND 2	\$509.73
Sep-17 REINS	FALLED MANWAY	\$615.16
Nov-17 CLEAN	ED AND REINSTALL MANWAY GST 2	\$1,103.24
Sep-17 VACTO	RED AND CLEANED GST	\$3,995.07
Feb-18 INSTAI	L/REMOVE TEMP WIRING	\$577.68
Feb-18 REPLA	CE CHEMICAL ROOM BREAKER	\$716.34
	LED LOANER BREAKER	\$1,742.50
	ED BOLTS ON SECURITY LIGHT POLE	\$846.72
May-18 PUCHA	ISED CONTROL TRANSFORMER CED BOOSTER PUMP 3 STARTER	\$4,790.72 \$4,232.10
	CED SITE GLASS AND SUPPORTS	\$736.20
Sen-18 REPLA	CED SITE GEASS AND SUFFORTS	\$5,992.50
Sep-18 REPAII		\$5,041.69
Nov-18 REPLA	CED 12" GATE VALVE	\$3,749.19
Dec-18 INSTAI	LED LEVEL TRANSDUCER	\$1,146.42
	FALLED MANWAY	\$1,063.43
Feb-19 SET G	ST CONTROLS	\$612.69
	CED WELL MOTOR CONTACTS	\$1,637.41
Feb-19 PURCI	HASED AIR RELEASE VALVE FALLED GST 2 MANWAY	\$2,490.40 \$859.68
Mar-19 GLEAN	IALLED GST 2 MANWAT	\$4,950.00
Apr-19 CLEAN	ED AIR RELEASE VALVE	\$951.30
May-19 REPLA	CED TIMER	\$1.015.88
Jun-19 REPLA	CED BLEACH PUMP	\$2,400.00
	CED LEAKING BLEACH PIPE	\$617.12
Jul-19 INSTAI	LED BACKUP BLEACH PUMP	\$2,400.00
Jul-19 INSTAL	LED BACKUP BLEACH PUMP TED MILTRONICS	\$2,400.00 \$1,123.23
	R AIR RELEASE VALVE	\$1,123.22
	RED LIGHTS/SECURITY	\$840.04
Feb-20 REPAII	RED AIR RELEASE VALVE	\$3,462.13
Mar-20 REPLA	CED BLEACH PUMP TUBE	\$873.58
Mar-20 INSTAL	L SURGE PROTECTION	\$2,964.07
Mar-20 REPAII	RLIGHTS	\$1,576.16
	CED GST LEVEL GAUGE	\$3,365.61
Apr-20 REPLA	CED GENERATOR BATTERIES	\$698.35
Apr-20 REPLA	CED LED LIGHTS L ISOLATION VALVE HPT	\$1,452.97 \$1,182.59
Apr 21 INSTAL	L DRAIN LINE/REPAIR PACKING	\$1,363.22
	URE WASHED HPT 2	\$1,565.31
Sen-21 REPLA	CED GATE VALVE BOLTS BP2	\$2,066.60
Aug-21 REPLA	CED AIR CONDITIONER	\$1,656.51
Sep-21 PULLE	D BP2	\$1,441.33
	CED BOOSTER PUMP 2	\$34,199.04
May-22 REPLA	CED AIR RELEASE VALVE	\$6,532.09
Aug-22 REPAII	RED GENERATOR	\$2,701.60
Oct-22 REPLA	CED BOOSTER PUMP 2 MOTOR	\$1,568.99 \$660.00
	CED PO4 PUMP	\$1,819.60
Fab.23 REPLA	CED TRANSFORMER BP ROOM	\$4,244.09
TOTAL		\$221,422.90

	LIFT STATION #1	
REPAIR DATE	DESCRIPTION	COST
Jan-15	INSTALLED SECURITY SYSTEM	\$1,288.0
Jan-15	REPLACED GENERATOR BATTERIES	\$667.0
Jan-15	RESET GENERATOR ANNUCIATOR	\$610.5
	RESET LIFT PUMP 3 MONITORED LIFT STATION	\$1,482.4 \$3,005.9
Feb-16	FARRICATED PANEL	\$830.6
	INSTALLED BATTERY CHARGER	\$555.1
	DERAGGED LIFT PUMPS REPLACED NATURAL GAS LINE	\$2,080.8 \$1,130.4
Jun-16	MODIFIED CHECK VALVE	\$756.5
Jun-16	REINSTALLED LP3	\$1,629.1
Jul-16	CLEANED LIFT STATION	\$28,429.5
Aug-16	CLEANED LP 1 CLEANED BOTH LPS	\$1,402.6 \$2,012.4
Jun-16	PURCHASE LIFT PUMPS	\$85.987.
Aug-16	PULL AND CLEAN LIFT PUMPS	\$1,903.7
Aug-16	INSTALL LP 3	\$1,280.
Sep-16	REPLACED BREAKERS AND OVERLOADS	\$6,292.4 \$918.1
Aug-17	PULL AND CLEAN LP 1 AND 2 CLEANED LIFT STATION AFTER HURRICANE	\$9.682.8
Aug-17	REPLACED RELAYS	\$601.4
	REPLACED VENT	\$2,133.5
	REPLACED GENERATOR BATTERIES	\$1,091.7
	PULLED AND CLEANED LIFT PUMPS	\$1,112.
	PULLED AND CLEANED LIFT PUMPS	\$847.
	PULLED AND CLEANED LIFT PUMPS	\$955.0
Aug-18	REAPRIED GUIDE RAILS PULL LP2	\$1,067.0 \$1,102.0
Oct-18	REPLACE DAMPENER	\$916.3
Oct-18	CLEANED LIFT STATION	\$5,459.6
	REPLACED SURGE PROTECTION	\$1,088.4
	INSTALLED CONTROL PANEL EXHAUST FAN REPAIRED RAILS	\$2,303.1 \$2,661.
Nov-18	INSTALLED SOFT START	\$2,792.
Jan-19	REPAIRED LIFT PUMP 2	\$17 500 5
Jan-19	WIRED IN AND TESTED LP2	\$566.I
	PULLED LP 1 PURCHASED GUIDE RAIL BRACKET	\$989.1 \$825.0
Apr-19	REPAIRED LP 1	\$18,168.4
Apr-18	REPAIRED MIXER PUMPS	\$1,531.6
	PULL LP 3	\$516.4
May-19	CLEANED LIFT STATION DUE TO GREASE REPLACED GENERATOR BATTERIES	\$25,808. \$643.
	REPLACED LP3 CONTACTS	\$1,722.i
Oct-19	PULL LP 2	\$1,053.7
	WIRE IN AND TEST LP2	\$1,071.6
Oct-19	PICK UP/DELIVER MIXERS REPAIRED LP2 CHECK VALVE	\$536.6 \$2.761.
	ADDITIONAL LS CLEANING	\$6,068.0
Feb-20	REPAIRED GUIDE RAIL	\$5,824.5
Mar-20	REPLACE AUTO DIALER KEYPAD	\$1,622.
Apr-20	PURCHASED/INSTALLED MIXERS CLEANED LIFT PUMPS	\$22,241.5 \$1,176.5
Apr-20	REPAIRED 2" AIR RELEASE VALVE	\$509.
May-20	DEWIRED LP 1	\$1,186.
May-20	PULL AND CLEAN LP 1 AND 2	\$1,182.
May-20	INSTALL SPARE LP CLEANED CHECK VALVE 1	\$1,075. \$1,279.
Aug-20	REPAIRED LP 1	\$24,109.
Aug-20	INSTALLED RENTAL GENERATOR	\$10,441.8
Sep-20	REPLACED FLOATS	\$1,184.
Nov-20	REPLACED MISSING GENERATOR CABLES PULLED AND DELIVERED MIXERS TO SHOP	\$1,703.3 \$1,587.5
	CLEANED LS	\$8,764.
	GENERATOR RENTAL	\$9,026.5
Jan-21	CLEANED LS	\$10,369.0
Anr-21	SET UP/TAKE DOWN GENERATOR GENERATOR RENTAL	\$1,386.5 \$15,552.5
	CLEANED LS	\$17.577.
	CLEANED LS	\$9,294.
	ANNUAL ELECTRICAL PM	\$1,059.
May-21	GENERATOR RENTAL GENERATOR RENTAL	\$8,023. \$4,011.
	GENERATOR RENTAL	\$8,023.
	INSTALLED NEW VFD LP 3	\$5,473.0
Jul-21	DEWIRE AND PULL LP3	\$1,014.0
Aug-21	CLEANED LS GENERATOR RENTAL	\$9,270. \$8,023.
Aug-21	CLEANED AND REPAIRED GUIDE RAILS	\$2,750.0
Sep-21	GENERATOR RENTAL	\$4,217.5
	CLEANED LP1 CHECK VALVE	\$1,457.
	REPLACED LIGHT BULBS CLEANED LS	\$1,770. \$6,050.
	REPLACED CHECK VALVE 1	\$6,050.1 \$5,678.1
Nov-21	CLEANED LS	
	GENERATOR RENTAL	\$1,632.1 \$4,217.1
	CHECK ATS AND WIRE UP GENERATOR	\$1,619.5
	GENERATOR RENTAL CLEANED CHECK VALVE 1	\$2,367. \$1.055.
	REBUILT GENERATOR	\$33,643.

	LIFT STATION #2	
REPAIR		
DATE	DESCRIPTION	COST
Apr-16 DERA	GGED PUMPS	\$1,392.91
Mar-17 INST/	LLED NEW CABLE HOLDERS	\$1,073.97
May-17 CLEA	NED LIFT STATION	\$859.60
Jul-17 NO PI	DWER/TRANSFER SWITCH GLITCH	\$1,463.09
Oct-17 CLEA	NED ATS AFTER HURRICANE	\$582.88
Apr-18 PULL		\$715.18
Jun-18 REPL		\$12,164.02
	NED LIFT STATION	\$2,246.2
	ACED GENERATOR	\$37,950.00
	ACED LP2 IMPELLER	\$3,968.13
	ACED LP1 IMPELLER	\$3,982.48
Jan-19 REPL	ACED LP 1 HANDLE	\$715.74
May-19 CLEA	NED LIFT STATION	\$2,020.88
Dec-19 PULL	AND CLEAN LP1	\$563.96
Dec-19 UPDA	TE DIALER	\$537.73
Oct-20 CLEA	NED LIFT STATION	\$1,573.39
Feb-22 REPL	ACED FLOAT	\$1,375.22
Mar-22 INVES	STIGATE CONTROLLER	\$1,666.30
Mar-22 REPL	ACED FLOATS	\$2,129.48
	NED LIFT STATION	\$1,377.42
Mar-22 REPL	ACED HYDRO RANGER	\$3,583.75
TOTA	L	\$81,942,3

LIFT STATION #3   DESCRIPTION	TOT	AL	\$81,942.39		
REPAIR DOATE  Jan-15 REPLACED COUNTATS TEM Fe1-15 REPLACED CONTACTS AS No-15 REPLACED CONTACTS AS No-16 REPLACED LOT ACTS AS No-17 REPLACED LOT ACTS AS May-17 CLEANED LIST STATION AS SEC-17 REPLACED LOT SOME REPLACED SSC-17 REPLACED MERCOD SWITCH SSC-17 REPLACED MERCOD SWITCH SSC-17 REPLACED DEVELOR SUPPLY AS-16 REPLACED LOT SCORE AS-16 R					
DATE DESCRIPTION COST  Jan-15 INSTALLED SECURITY SYSTEM  F8-15 REPLACED CONTACTS ATS  No-15 REPLACED LP  Ma-16 REPLACED LP  Ma-17 CLEANED LF STATION  AUG-17 PULLED AND RASPECT LP3  SS-17 PEPLACED POWER SUPPLY  SS-17 PEPLACED POWER SUPPLY  AG-18 REPLACED LPW STATION  Aug-17 REPLACED POWER SUPPLY  SS-17 PEPLACED POWER SUPPLY  Ag-18 REPLACED LPW STATION  Ag-18 REPLACED LPW STATION  Ag-19 BOWER DEPLACED SWITCH  Ag-19 BOWER DEPLACED SWITCH  Ag-19 BOWER DEPLACED SWITCH  Ag-19 BOWER DEPLACED TO SWITCH  Ag-19 REPLACED DEPLACED  SS-10 SS					
Fe-15 REPLACED CONTACTS ATS No-15 REPLACED CONTACTS ATS No-15 REPLACED LIFE No-15 REPLACED POWER SUPPLY Sep-17 REPLACED POWER SUPPLY Sep-17 REPLACED POWER SUPPLY Sep-17 REPLACED AND FORMERS April 18 REPLACED AND FORMERS April 18 REPLACED AND FORMERS April 18 REPLACED LIFE SUPPLY April 19 LIFE SUPPLY April 19 LIFE SUPPLY April 19 LIFE SUPPLY April 19 REPLACED LIFE SUPPLY April 19 REPLACED DES SUPPLY April 19 REPLACED DES SUPPLY April 19 LIFE SUPPLY SUP		DESCRIPTION	COST		
No-19 REPARED LPT May-17 PULLED LPT STATION May-17 CLEANED LPT STATION May-17 CLEANED LPT STATION May-17 PULLED AND REPECT LPS May-17 PULLED AND REPECT LPS May-17 PULLED MIN STATION Sep-17 REPLACED MECODE SWITCH Sep-17 REPLACED MECODE SWITCH Sep-17 REPLACED MECODE SWITCH Sep-17 REPLACED MECODE SWITCH May-18 LPC MAY-18 REPLACED AND MAY-18 REPLACED AND MAY-18 REPLACED LPT STATION Apr-18 DEWRELD LPT STATION Sep-18 REPLACED LPT STATION Sep-18 REPLACED LPT STATION May-18 CLEANED LPT MAY-18 CLEANED LPT MAY-1	Jan-15 INST	TALLED SECURITY SYSTEM			
Mu-19 REPARED GATE  \$53.460 C0-19 CLEANED LISTATION  AUG-17 PULLED AND INSPECT LP3  \$50.02 Aug-17 REPLACED DEFOOD SWITCH  \$50.03 Aug-17 REPLACED PULPS ST POINTS  \$50.03 Aug-18 RETURNED REPLACED AND AUG-18 Aug-19 VACIDODE LP3 ST PULP ST PULPS  Aug-19 VACIDODE LP3 ST PULP ST PULP ST PULP ST PULP AUG-19 Aug-19 VACIDODE LP3 ST PULP ST P	Feb-15 REF	LACED CONTACTS ATS			
O-1-10 CLEMBEL IS \$17.30 MM-PT CLEMBEL IS \$17.30 MM-PT CLEMBEL IS \$17.30 MM-PT PULLED AND CLEMBEL IP \$20.00 MM-PT PULLED AND CLEMBEL IP SERVICE IN \$170.00 MM-PT PULLED AND CLEMBEL IN \$170.00 MM-PT PULLED CHEMBEL IN \$170.00 MM-PT PULLED LET STATION MM-PT PULLED LET	Nov-15 REF	'AIRED LP1			
May-TP CLEANED LET STATION  \$0.0.15  May-TP PILED AND RESPECT LPS  \$0.0.15  \$0.0.17	Oct-16 CLE	ANEDIS			
Aug-17 PULLED AND INSPECT LP3 \$50.00 Aug-17 PURPASED PULP SET POINTS \$50.00 Aug-17 PURPASED PULP SET PURPASED AUg-17 PURPA	May-17 CLE	ANED LIST STATION			
Sei-TI REPLACED DEVECUS SUPPLY \$1,224.56 Sey-TI REPLACED MERCOD SWITCH \$269.53 Sey-TI REPLACED MERCOD SWITCH \$2,277.56 API-TI REPLACED ATS API-TI REPLACED ATS API-TI REPLACED ATS API-TI REPLACED TATS API-TI REPLACED TATS API-TI REPLACED TATS API-TI REPLACED TATS Sey-TI REPLACED CHEMENT STATION API-TI REPLACED DEFINATION SEY-TI API-TI REPLACED TATION API-TI REPLACED TATION SEY-TI API-TI API	Aug-17 PUI	LED AND INSPECT LP3	\$550.62		
\$69-77 REPLACED MERCOLD SWITCH \$69-77 BPRASED PUMP SET PENTS \$700-85 \$	Aug-17 PUL	LED AND CLEANED LP3			
Sept-17 BYPASSED PLUPS PST POINTS \$706.56 Dec-17 REPLACED AUTO DOLLER \$22.77.56 April DEWREID LP2 SET LUB BYPASS \$666.50 May-18 RETURNED RENTAL BYPASS PLUP John-18 VACTORED LET STATION \$1,92.77 Sept-18 SEPT SEPT SEPT SEPT SEPT SEPT SEPT SEPT	Sep-17 REF	LACED POWER SUPPLY	\$1,224.58		
De-17 REPLACED AITO DIALER 32.277.86 April REPLACED AIS THE BYPASS MAY BE THE STATE OF THE STATE	Sep-17 REF	LACED MERCOID SWITCH			
Ag-19 BERPLACED ATS \$5,091.60 Ag-19 DEWEND LOT SET HE MYPASS AUMP Ag-19 DEWEND LOT SET HE MYPASS AUMP Ag-19 DEWEND LOT SET HE MYPASS AUMP Ag-19 DEWEND AUMP					
May-19 RETURNED RETAIL REPASS PLANE \$11.00 \$3.00.00 \$1.00	Apr-18 REF	PLACED ATS	\$5,081.63		
Juli-19 WACTORED LIFT STATION \$1,932.74 Sey-18 REPLACED DEVERATION \$27,950.00 Sey-18 REPLACED DEVERATION \$1,932.74 April REPLACED AIR CELL \$1,000.00 Sey-20	Apr-18 DEV	VIRED LP2 SET UP BYPASS			
Sep-18 REPLACED GENERATOR \$17,950.00					
Jan-19 REPLACED PLODEDE GOUPMENT 38,500.00 April REPLACED ANY CENTRAL STATE AND APPLICATION STATE AND APPLICATION SPECIAL STATE AND APPLICATION SPECIAL STATE AND APPLICATION APPLICATION STATE AND APPLICATION APPLICATION APPLICATION APPLICATION AND APPLICATION APPLICATIO	Jun-18 VAC	HORED LIFT STATION	\$1,932.74		
Ag-10 REPLACED AIR CELL \$733.86 May-10 CLEANED LET STATION \$1,220.46 May-10 CLEANED LET STATION \$1,220.46 May-10 CLEANED LET STATION \$1,220.64 May-21 CLEANED LET STATION \$1,205.54			\$8,500.00		
May-90 CLEANED LET STATION \$1,428.43 (Sep. 2012 REPLACED AND COLOR OF COLOR	Apr-19 REF	PLACED AIR CELL	\$733.86		
Oct-20 CLEANED LEFT STATION \$1,206.54  Now-21 CLEANED LEFT STATION \$1,206.54			\$1,428.43		
Nov-21 CLEANED LIFT STATION \$1,205.54					
	Oct-20 CLE	ANED LIFT STATION	\$1,220.64		
TOTAL \$78,723.03	NOV-21 CLE	ANED LIFT STATION	\$1,205.54		
TOTAL \$76,723.06					
TOTAL \$76,723.08					
TOTAL \$76,723.08	l		em 7		
	101	AL	\$/6,/23.08		

EPAIR	WATER LINE REPAIRS		Jan-19 20323 ALLEGRO SHORES - C Jan-19 8954 SHIREVIEW - C	\$1,426.55 \$3,133.26
Jan-15	ADDRESS 8627 PINES PLACE - C	COST \$4,328.75	Jan-19 20526 PERRYOAK - C Jan-19 20014 EITHGEENTH FAIRWAY - C Jan-19 20515 RIVERSIDE PINES - C	\$4,308.30 \$4,679.65 \$2,197.77
Jan-15 Feb-15	W LAKE HOUSTON; FM 1960	\$1,863.59 \$1,736.47 \$1,148.67	Jan-19 20014 EITHGEENTH FAIRWAY - C Jan-19 20515 RIVERSIDE PINES - C Feb-19 8523 ATSCOCITA LAKE - I Feb-19 6909 ATASCOCITA RD - I Mar-19 8510 PINES PLACE - C	\$2,681.76 \$4,981.66 \$2,932.66
Mar-15 Mar-15 Jun-15	20300 ALLEGRO SHORES - I 8338 ATASCOCITA LAKE WAY - C 8406 ATASCOCITA LAKE WAY - C 21222 ATASCOCITA PLACE - I PINE ECHO;PINE SHORES - C	\$2,408.44 \$2,491.30 \$2,135.64	Mar-19 19511 SHOREVIEW - I Mar-19 18915 ATASCA OAKS - C	\$2,347.55 \$767.27 \$3,399.42
Jun-15 Jun-15 Jun-15	PINE ECHO; PINE SHORES - C KINGS RIVER; ATASCOCITA SHORES - I 7803 LAKE MIST - C	\$4,643.85 \$2,467.00 \$57.350.34	Mar-19 8247 MAGNOLIA GLEN - I Apr-19 8343 ATASCOCITA LAKE WAY - I Apr-19 KINGS PARKWAY:FM 1960	\$1,271.55 \$5,779.41 \$4,448.37
Jun-15 Jun-15 Jun-15	PINE ECHO;PINE SHORES - C KINGS RIVER;ATASCOCITA SHORES - I 7803 LAKE MIST - C 20422 PERRYOAK - C 8203 MAGNOLIA GLEN - I 20315 ARROW COVE - C PINE ECHO;PINE SHORES - I 20339 ATASCOCITA SHORES - C CLEANED AND OPERATED VALVES	\$3,480.62 \$2,861.71 \$3,915.68	Mar-19 7/00 BEAVER LAKE - C Mar-19 8347 MAGNOLIA GLEN - I Apr-19 8343 ATASCOCITA LAKE WAY - I Apr-19 INDS PARKWAY-FM 1950 May-19 8303 ACAPULGO COVE - I May-19 BOSTRICT AREA - METER TESTING Jun-19 7711 PINE CUP - C	\$2,789.52 \$4,363.14 \$12,111.00 \$3,314.00
Jun-15 Jul-15 Jul-15	PINE ECHO; PINE SHORES - I 20339 ATASCOCITA SHORES - C CLEANED AND OPERATED VALVES	\$3,967.68 \$6,434.08 \$10.293.06	JUINTS GOTS SEVENTEENTH GREEN C	\$8,023.69 \$2,741.94
Jul-15 Sep-15 Aug-15	19611 PINE CLUSTER - C 17903 DEATON - C 8003 HURST FOREST - C 19711 HURSTWOOD - C	\$1,263.90 \$2,727.43 \$993.98	Jun-19 20007 EIGHTEENTH FAIRWAY-1 Jun-19 2711 ATASCOCITA ROAD - 1 Jun-19 8603 ATASCOCITA ROAD - 1 Jun-19 8603 ATASCOCITA ROAD - 1 Jun-19 8603 FAIRWAY - 1 Jun-19 7525 FM 1960 - 1 Jun-19 1847 PINE SHORES - C Jun-19 KINGS PARKWAY FV - C Aug-19 8020 FM 1960 - C Aug-19 8030 FM 1960 - C Aug-19 8030 FM 1960 - C Aug-19 8030 FM 1960 - C	\$676.47 \$1,401.13 \$2,899.79 \$2,832.29
Oct-15	20510 SUNNY SHORES - C 20206 ATASCOCITA I AKE	\$993.98 \$3,199.05 \$1,366.75	Jul-19 7525 FM 1960 - I Jul-19 8419 PINE SHORES - C Jul-19 KINGS PARKWAY FV - C	\$5,084.61 \$2,641.50
Oct-15 Oct-15 Aug-15	8334 BUNKER BEND - C 7802 HURST FOREST - C 8315 SHORE GROVE - C	\$7,911.10 \$1,788.86 \$514.21 \$3,394.63	Aug-19 8502 FM 1960 - C Aug-19 8300 FM 1960 - C Aug-19 8742 TIMBER VIEW - C	\$3,212.52 \$1,322.76 \$10,641.36 \$4,298.80
Oct-15 Oct-15	8315 SHORE GROVE - C 20543 ATASCOCITA SHORES - C 8723 PINES PLACE - C 20508 ATASCOCITA SHORES - C 20310 SPOONWOOD - C	\$3,747.85 \$3,661.83	Aug-19 8/30U FM 1980 - C Aug-19 8/74Z TIMBER VIEW - C Aug-19 8/514 PINES PLACE - C Aug-19 2/0111 EIGHTEENTH FAIRWAY - I Aug-19 8/00 FM 1980 - I Sep-19 8/603 PINES PLACE - C	\$1,941.12 \$3,996.45
		\$11,368.97 \$1,182.14 \$4,325.73	Sep-19 8603 PINES PLACE - C Oct-19 19703 SWEETGUM FOREST - I Oct-19 20403 WOODSONG - I	\$5,173.78 \$1,468.25 \$1,072.41
Oct-15 Oct-15	7710 HURST FOREST - C 8000 SHORE WINE 18007 AUTUMN CHEEK - C 18007 AUTUMN CHEEK - C 18007 AUTUMN CHEEK - C 18002 AUTUMN CHEEK - C 18003 HORE WINE 18003 SHORE WINE 18003 SHORE WINE 18003 SHORE WINE 18003 CHEEK THE ARWAY - C 19003 SWEET FOREST - C 20007 SUMMY SHOREST - C	\$1,691.54 \$2,661.06 \$3,068.52	Sey-19 MIGG PMES FLAGE - C 0-419 19703 VISCETUM FOREST-1 0-419 2003 VISCODSONG-1 0-419 19803 VISCETUM FARRIVAY - C 0-419 3003 VISCETUM FARRIVAY - C 0-419 2003 VISCETUM FARRIVAY - C 0-419 19803 FARSOCITAL NASE - C 0-419 19803 FARSOCITAL NASE - C 0-419 19803 FARSOCITAL NASE - C 0-419 PMES FARSOCITAL NASE - C 0-419 PMES FARSOCITAL NASE - C 0-419 PMES FARSOCITAL NOSE - C 0-	\$4,164.82 \$1,115.54 \$2,476.59
Oct-15 Oct-15	19523 AUTUMN CREEK - C 6300 FM 1960 20319 ATASCOCITA SHORES	\$5,227.53 \$5,442.06 \$9,045.70	Oct-19 20230 ATASCOCITA LAKE - C Oct-19 19619 PINE CLUSTER - C Oct-19 PINE ECHO - C	\$1,947.71 \$3,702.60 \$2,893.00
Oct-15 Oct-15	19606 HURSTWOOD - C 7807 BEAVER LAKE - C 8930 SHOREVIEW - C	\$2,863.62 \$6,303.04 \$1,034.92	Oct-19 PINES PLACE - C Nov-19 7011 FM 1960 - C Dec-19 20266 IVY POINT - C	\$27,052.51 \$8,828.37 \$3,246.32 \$4,088.15
Oct-15 Oct-15	8218 AMBER COVE - C 8022 TWELFTH FAIRWAY - C 19703 SWEET FOREST - C	\$1,171.50 \$12,269.95 \$1,919.39 \$2,556.33	Dec-19 20123 SUNN Y SHORES - C Dec-19 19514 SANDY SHORE - C Dec-19 20914 ATASCOCITA POINT - C	\$3,340.57 \$4,932.70
Nov-15 Nov-15	19515 GAMBLE OAK - C 20006 LEGEND OAK - C	\$2,556.33 \$1,568.42 \$4,049.35 \$4,935.76	Jan-20 8423 ATSCOCTA EARE WAT - C Jan-20 20415 WOODSONG - I Jan-20 8318 BUNKER BEND - C	\$3,494.87 \$2,375.39 \$3,834.88 \$5,074.19
Dec-15 Nov-15	20006 LEGEND OAK - C 20339 ALLEGRO SHORES - C 20411 PERRYOAK - I 20115 MAGNOLIA BEND - C 8218 AMBER COVE I	\$1,902.17 \$1,644.72 \$1,903.00	Jan-20 8316 BUNKER BEND - C Jan-20 8727 PINES PLACE - C Jan-20 7503 KINGS RIVER - C Jan-20 7702 PINEHURST SHADOW - C	\$3,475.19
Nov-15 Dec-15	8218 AMBER COVE - I 20014 EIGHTEENTH FAIRWAY - I 20115 ATASCOCITA SHORES - I 8007 SEVENTEENTH GREEN - C	\$6,256.40 \$4,903.00 \$2,936.31	Mar-20 8247 MAGNOLIA GLEN - i Feb-20 20514 PERRYOAK - I Feb-20 8015 SEVENTEENTH GREEN - C Feb-20 19503 ATASCOCITA SHORES - I	\$1,407.81 \$1,228.68 \$8,899.16 \$3,740.17
Jan-16	19511 SWEETGUM FOREST - C	\$2,225.98 \$2,102.09 \$556.01	Mar-20 19907 PINEHURST TRAIL - I Mar-20 20220 ATASCOCITA SHORES - C Mar-20 8503 PINES PLACE - C	\$4,387.88 \$2,887.00
Feb-16	20015 PINEHURST BEND - I 8230 MAGNOLIA GLEN - C 20510 RIVERSIDE PINES - C 8003 HURST FOREST - C	\$1,959.73 \$6,046.17 \$4,834.19	Feb-22 20514 PERRYODA: -1 Feb-22 8015 SEVENTEENTH GREEN - C Feb-20 19503 ATASCOCITA SHORES - I Mar-20 19507 PINEHURST TRAIL - I Mar-20 20220 ATASCOCITA SHORES - C Mar-20 8030 PINES PLACE - C Feb-20 20226 ATASCOCITS SHORES - C Apr-20 2025 FOREST STREAM - I Apr-20 19523 HURSTWOOD - I	\$3,289,96 \$1,131.41 \$1,533.44 \$1,207.69
Nov-15 Jan-16 Mar-16	8004 PINES I - C 20010 EISHTEENTH FAIRWAY - I 8014 PINE CUP - I 20315A SUNNY SHORES - C 8300 FM 1980 EAST - C 19619 GAMBLE OAK - C	\$3,280.48 \$2,097.78	Apr-20 0114 FINE GREEN - C	\$3,466.05 \$1,961.91
		\$3,048.30 \$2,444.82 \$3,442.58 \$1,601.23	Apr-20 BSIZE PINES PLACE - 1 C May-20 7811 TAMARRON COURT - C May-20 18510 SWEETGUM FOREST - C May-20 20410 PERRYOAK - 1 May-20 8707 PINES PLACE - 1 May-18 1 NOBLE RUN - 1 May-20 8707 PINES HORES - C	\$8,874.93 \$3,317.36 \$1,679.26 \$2,152.24 \$3,768.72
Apr-16 May-16 May-16	19726 SWEET FOREST - I 8322 SHOREGROVE - I ATASCA OAKS FV - C	\$940.57 \$716.40 \$2,986.82	May-20 20119 ATASCOCITA SHORES - I May-18 1 NOBLE RUN - I May-20 8407 PINE SHORES - C	\$513.87 \$1.706.43
May-16 Mar-16 May-16	8202 SHOREGROVE - C 19726 SWEET FOREST - I 8322 SHOREGROVE - I ATASCA OAKS FV - C 20032 PATASCOCITA SHORES - C 20032 PATASCOCITA PINES - C 8202 ARROW COVE - C 8015 SEVENTEENTH GREEN - C 18923 ALTRUM CREFK - C	\$3,146.90 \$8,421.19 \$1,603.25	Jun-20 7821 FM 1960 E - C Jun-20 7821 FM 1960 E - C Jul-20 20246 ATASCOCITA LAKE - C	\$3,083.68 \$1,207.69 \$3,052.98
Jun-16 Jul-16 Jul-16	8202 ARROW COVE - C 8015 SEVENTEENTH GREEN - C 19623 AUTUMN CREEK - C	\$5,925.15 \$2,039.37 \$7,138.91	Aug-20 19710 SWEET FOREST - I Jul-20 20408 DAWN MIST - I Aug-20 21102 ATASCOCITA PINES - C Aug-20 20510 RIVERSIDE PINES - C Aug-20 8007 TWELFTH FAIRWAY - C	\$3,219.16 \$1,600.83 \$3,048.76
Jul-16 Jul-16 Jul-16	19623 AUTUMN CREEK - C 8722 SUMMIT PINES - I 19511 NEHOC - I 7807 CHERRY PLACE CT - I 7815 LAKE MIST COURT - I	\$664.23 \$1,042.55 \$2,037.52 \$6,193.83	Aug-20 20510 RIVERSIDE PINES - C Aug-20 8007 TWELFTH FAIRWAY - C Aug-20 19298 W LAKE HOUSTON - I Aug-20 20510 PERRYOAK - C	\$2,261.27 \$3,812.63 \$3,330.52 \$6,813.24
Jul-16 Aug-16	7815 LANE MIST COURT - 1 19507 AUTUMN CREEK - C 20347 ACAPULCO COVE - C 7707 PINE CUP - I 8906 SHOREVIEW - I	\$2,703.02 \$3,782.50 \$1,962.85	Sep-20 20338 ATASCOCITA SHORES - C Sep-20 FM 1960	\$9,314.38 \$5,203.91
Sep-16 Sep-16	85319 SHOREVIEW - I 8523 PINES PLACE - C	\$2,270.74 \$1,115.74 \$3,078.73	Sep-20 20518 FOREST STREAM - C Sep-20 8338 BUNKER BEND - I Oct-20 19818 SWEETGUM FOREST - C Oct-20 8003 SEVENTEFNTH GREEN - C	\$9,852.50 \$2,255.06 \$4,106.41 \$4,457.91
		\$1,015.41 \$1,997.90	Oct-20 19818 SWEETGUM FOREST - C Oct-20 8003 SEVENTEENTH GREEN - C Oct-20 8002 TWELFTH FAIRWAY - I Oct-20 8000 TM 1960 - C Oct-20 FM 1960	\$2,493.66 \$2,290.03
Oct-16 Nov-16 Nov-16	8322 SHOREGROVE - I 8122 TWELFTH FAIRWAY - C 20018 PINEHURST PLACE - C	\$3,567.03 \$2,416.66 \$2,382.16 \$969.47	Oct-20 FM 1960 Nov-20 8311 ATASCOCITA LAKE - I Dec-20 20319 SPOONDWOOD - I Jan-21 20110 ATASCOCITA LAKE - I	\$18,984.35 \$3,494.13 \$2,915.18 \$2,994.38
Oct-16 Nov-16 Nov-16	6725 ATASCOCITA ROAD - C 8010 TWELFTH FAIRWAY - C 19918 SWEETGUM FOREST - C	\$3,655.78 \$3,400.30 \$2,748.21	Feb-21 18918 TOWN CENTER - C Feb-21 8722 TIMBER VIEW - C Feb-21 8019 SEVENTEENTH GREEN - C	\$1,893.55 \$4,492.50 \$5,775.22
Nov-16 Nov-16 Nov-16	8115 PINE GREEN: C 2010 AMAGNICA BERD - C 2010 AMAGNICA BERD - C 8122 TIVELTH FARWAY - C 20015 PREMIURS FLACE - C 6725 ATASCOCITA ROMD - C 19018 SWEETCHINF PLACE - C 20015 AMAGNICA BERD - I 20015 MAGNICA BERD - I 20015 MAGNICA BERD - I 20015 MAGNICA BERD - C 20015 MAGNICA COCHE - C 20015 MAGNICA LINE WAY - C 20015 MAGNICA COCHE - C 20015 MAGNICA C 20015 MAGNI	\$1,653.26 \$3,515.75 \$2,094.02	Des-20 20319 SPODOWOOD - 1 Jan-21 20110 SPOSDOWOOD - 1 Jan-21 20110 SPOSDOWOOD - 1 F69-21 18918 TOWN CENTER - C F69-21 18918 TOWN CENTER - N F69-21 69019 SEVENTEENTH GREEN - C F69-21 7806 MAGNOUA COVE - 1 Mar-21 7805 MAGNOUA COVE - 1 Mar-21 7805 MAGNOUA COVE - C Mar-21 2811 FM 1980 - C Mar-21 7910 LAGO VISTA - 1 Mar-21 2215 MARSE N COVENTON MARSHED SEVENTON SEVENTON MARSHED SEVENTON SEVE	\$1,442.50 \$14,305.99 \$1,155.64 \$3,425.63
Dec-16 Dec-16 Dec-16	7910 SEVENTEENTH GREEN - C 20331 ACAPULCO COVE - C 20342 ALLEGRO SHORES - C	\$4,720.61 \$4,653.77 \$4,723.76	Mar-21 7710 LAGO VISTA - I Mar-21 8215 AMBER COVE - C Mar-21 19240 W LAKE HOUSTON	\$4,616.04
Jan-17 Jan-17 Dec-16	7514 PINEHUKST TRAIL - C 8406 ATASCOCITA LAKE WAY - C 7501 FM 1960 EAST - C	\$2,468.99 \$2,094.11 \$23,597.73 \$2,046.02	Apr-21 7214 FM 1960 Apr-21 FM 1960 May-21 19211 W LAKE HOUSTON May-21 7501 FM 1960	\$6,558.36 \$15,726.20 \$10,233.38 \$4,346.71
	20286 NY POINT - C 8102 TWELFTH FAIRWAY - C 8319 LAUREL LEAF - C 20010 FAWN HOLLOW - C	\$2,705.39 \$735.54	May-21 7417 FM 1960 May-21 7811 LAKE MIST - C	\$1,704.52 \$24,526.57 \$1,112.55 \$1,237.82
Mar-17 Mar-17 Apr-17	20010 FAWN HOLLOW - C 8739 PINES PLACE - C 19926 EIGHTEENTH FAIRWAY - I 19510 SUNCOVE - C 8619 PINES PLACE - C	\$4,390.59 \$2,341.45 \$6,007.08 \$2,120.55	May-21 7417 FM 1960 Jun-21 FM 1960 Jul-21 20307 SUNNY SHORES - I Jul-21 7126 FM 1960	\$2,598.11 \$2,840.99
Apr-17 May-17 May-17	19510 SUNCOVE -C 8619 PINES PLACE - C 20335 ACAPULCO COVE - I 8323 LAUREL LEAF - C	\$2,603.08 \$2,353.85 \$2,286.13	Jun-21 FM 1960 - 2585563 Jul-21 8602 FM 1960 Jul-21 7711 LAGO VISTA - C Jul-21 6300 KINGS PARKWAY	\$1,266.71 \$1,193.96 \$3,852.26
May-17	8323 LAUREL LEAF - C 7815 MAGNOLIA COVE CT 8750 FM 1980 E 8811 PINE SHORES DR	\$3,258.79 \$2,803.37 \$913.13 \$768.65	Jul-21 6300 KINGS PARKWAY Jun-21 FM 1980 - BURGER KING Jun-21 FM 1980 - PANDA EXPRESS Jun-21 FM 1980 - MCDONALDS	\$1,430.00 \$4,963.47 \$2,648.97 \$3,291.97
Jun-17 Jun-17	20411 SPOONWOOD DR 8735 PINES PLACE DR - C	\$768.65 \$2,153.64 \$3,545.23 \$1,692.04	Jul-21 FM 1980 - MCDONALDS Jul-21 FM 1980 - 2594541 Aug-21 20214 ATASCOCITA LAKE - I Aug-21 6924 FM 1960 C	\$3,291.97 \$21,794.23 \$3,337.85 \$5.161.89
	7411 FM 1960 E 20323 SUNNY SHORES - I REPAIRED 7 COMMERCIAL METERS REPAIRED 5 COMMERCIAL METERS	\$1,692.04 \$1,118.25 \$2,794.00 \$577.50	Aug-21 6324 FM 1960 - C Aug-21 6721 FM 1960 - C Jul-21 6300 FM 1960 - C Aug-21 8727 FM 1960 - C	\$3,075.58 \$1,148.58 \$1,867.67
May-17	MATERIALS FOR 16 VALVES	\$17,811.55 \$11,438.22 \$999.10	Sep-21 7130 FM 1960 - C	\$1,019.78 \$5,678.55
Aug-17 Sen-17	7915 DEATON - I 8018 PINE CUP DR 20310 Arrow Cove Dr 8323 REBAWOOD - C	\$955.98 \$1,036.75 \$10,216.71	Sep-21 19911 SWEETGUM FORET - C Sep-21 89123 17TH GREEN - I Oct-21 7927 FM 1960 EAST - C Nov-21 7811 FM 1960 EAST - C	\$4,143.90 \$1,870.59 \$4,477.16 \$5,720.81
Sep-17 Sep-17	8026 SEVENTEENTH GREEN - I 7807 CHERRY PLACE CT - C	\$2,266.92 \$9,872.10 \$1,493.69	Nov-21 8114 REBAWOOD - I Nov-21 8110 REBAWOOD - C	\$1,692.97 \$1,055.27 \$1,963.92
Oct-17	8930 SHORE VIEW - C 8723 PINES PLACE - C 8030 TWELFTH FAIRWAY - C 20422 WOODSONG - C	\$2,539.85 \$3,143.95 \$1,668.37	Oct-21 7041 FM 1960 E - C Nov-21 KROGER - INSTALL VALVE Jan-22 8306 BUNKER BEND - I Jan-22 20015 SWEETGUM FOREST - C	\$17,056.33 \$2,877.33 \$4,541.02
Oct-17	19611 PINE ECHO - C 20510 PERRYOAK - C 8300 FM 1960 METER 8610 TIMBER VIEW - C	\$7,316.28 \$1,507.52 \$9.362.10	Jan-22 20246 ATASCOCITA LAKE - I Feb-22 8323 LAUREL LEAF - I Feb-22 20246 ATASCOCITA LAKE - I Feb-22 7927 FM 1960 EAST - C	\$20,955.95 \$4,076.94 \$6.328.69
Oct-17 Oct-17 Nov-17	8610 TIMBER VIEW - C 8410 BUNKER BEND - C 20430 PERRYOAK-C	\$2,079.00 \$2,578.62 \$8,210.09 \$2,139.33	Feb-22 7927 FM 1960 EAST - C Feb-22 20515 RIVERSIDE PINES - I Mar-22 8538 ATASCOCITA LAKE - C	\$1,655.06 \$1,250.47 \$7,622.45
Dec-17 Dec-17 Dec-17 Dec-17	NINGS PARKNYAY - MYDIKANT -  'ATASCA OAKS - HYDRANT  'ATASCA OAKS/KINGS PARKWAY - HYDRANTS  8423 REBAWOOD - C	\$2,139.33 \$748.31 \$3,731.55 \$4,573.32 \$2,359.29	red-22 0014 FM 1980 EAST - C Mar-22 20007 ATASCA VILLAS - C Mar-22 8003 PPINE CUP - I Mar-22 6811 ATASCOCITA ROAD - I	\$9,852.67 \$5,805.67 \$1,751.43 \$3,559.63
Dec-17 Jan-18 Jan-18	20419 ATASCOCITA SHORES 8010 REBAWOOD - C ATASCA OAKS HYDRANT	\$3,666.96 \$605.33	Feb-22 20515 RIVERSIDE PINES - I Mar-22 8534 RTM 1900 EAST - C Mar-22 8050 TARSCA VILLAS - C Mar-22 8050 TARSCA VILLAS - C Mar-22 8811 ATASCOCITA ROAD - I Mar-22 8811 ATASCOCITA ROAD - I Mar-22 20278 PIV POINT CIRCLE - I Mar-22 20278 IV OINT CIR	\$1,655.06 \$1,052.55 \$2,332.24 \$3,796.83
Jan-18 Jan-18 Feb-18 Feh-19	SHO BUNKER BEND - C 20290 PERRYONA - HYDRANT KINGS PARKWAY - HYDRANT KINGS AD SHEEP SHEWNY - HYDRANTS 8423 REBAVIOOD - C 20210 FARSOCOTA SHORES 20210 FARSOCOTA	\$3,448.57 \$2,375.25 \$3,106.23 \$2,019.63	Apr-22 /435 h M 1960 EAST Mar-22 20403 WOODSONG - I Apr-22 8001 FM 1960 Apr-22 20927 ATASCOCITA POINT - I	\$3,796.83 \$6,496.32 \$3,636.70 \$2,580.40
Mar-18 Mar-18 Apr-18	8338 ATASCOCITA LAKE WAY - C 8731 PINES PLACE - C 8214 SHOREGROVE - C	\$4,431.94 \$3,431.57	Apr-22 2000 FM 1960 Apr-22 20927 ATASCOCITA POINT - I Apr-22 19511 SANDY SHORE - C Apr-22 20319 ATASCOCITA SHORE - C Apr-22 20319 ATASCOCITA SHORE - C	\$9,293.63 \$12.290.00
Apr-18 Apr-18	20003 A LASCUCITA SHORES - C 8019 REBAWOOD - C 8331 LAUREL LEAF - C 10018 BIGHTEENTH FAIRWAY C	\$6,436.23 \$2,935.94 \$1,522.39 \$1,130.34	Apr-22 8107 REBAWOOD - C May-22 16 KINGS RIVER COURT - I May-22 7603 KINGS RIVER CRLE - I May-22 8134 TWELFTH FAIRWAY - C Jun-22 20004 PINEHURST BEND - I	\$5,303.41 \$1,149.17 \$3,145.59 \$9,969.80 \$3,075.90
Apr-18	8331 LAUREL LEAF - C 19918 EIGHTEENTH FAIRWAY - C 20419 SPOONWOOD - C 7814 TWELFTH FAIRWAY - C 8014 PINE CUP - C	\$1,130.34 \$3,145.69 \$4,227.35 \$3,541.21	Jun-22 8411 FM 1960 - C Jun-22 34 KINGS RIVER COURT - I	\$3,075.90 \$10,187.16 \$1,213.94 \$10.013.35
May-18 May-18	19520 PINEHURST TRAIL - C ATASCA OAKS FM 1960-C	\$6,334.31 \$3,150.28 \$1,923.14	Jul-22 8406 ATASCOCITA LAKE WAY - C Aug-22 8602 FM 1960 - I	\$6,765.95 \$1,437.32
Jun-18	20502 RIVERSIDE PINES - I 20007 PINEHURST BEND - I 8211 LAKE SHORE VILLA - I 8710 FM 1980	\$2,164.48 \$1,868.61 \$4,686.21	Aug-22 7914 TWELFTH FAIRWAY - I Aug-22 8006 FM 1960 - C Sep-22 8411 FM 1960 - C Sep-22 21010 KINGS RIVER PT - I	\$2,174.74 \$8,048.30 \$4,258.01 \$4,455.34
Jun-18	20263 ATASCOCITA SHORES - I 8735 PINES PLACE - I	\$1,517.70 \$1,389.46 \$2,538.19	Sep-22 8009 FM 1960 - i Sep-22 19615 HURSTWOOD - C	\$4,202.40 \$3,526.51
	8734 PINES PLACE - C 8750 FM 1980 E 20019 SWEETGUM FOREST - I 8739 PINES PLACE - C 8731 PINES PLACE - C	\$778.31 \$3,458.34 \$7,779.47	Jun-22 6920 FM 1960 - C Jun-22 8751 FM 1960 - C Oct-22 19515 SANDY SHORE - I Oct-22 20218 ATASCOCITA SHORE - I	\$8,048.30 \$21,423.63 \$1,343.22 \$4,351.92
Aug-18 Aug-18	20228 SUNNY SHORES - C 20607 ATASCOCITA SHORES - C	\$2,620.43 \$4,672.74 \$1,502.12	Oct-22 6603 ATASCOCITA ROAD - C Oct-22 20014 ATASCA VILLAS - C Nov-22 19726 SWEETGUM FOREST - I	\$4,633.36 \$2,462.50 \$1,628.92
Aug-18 Aug-18 Aug-18	7806 PINE GREEN - C ATASCOCITA SHORES 8306 BUNKER BEND - C	\$2,125.90 \$12,704.48 \$2,266.60	Nov-22 20915 ATASCOCITA POINT - I Nov-22 20519 ATASCOCITA SHORES - I Dec-22 8010 TWELFTH FAIRWAY - I	\$2,145.94 \$1,017.10 \$2,428.66
Sep-18	20015 LEGEN OAKS - C 20327 ACAPULCO COVE - C 8222 AMBER COVE - C 8815 SUMMIT PINIES - C	\$2,579.92 \$4,867.77 \$4,297.22 \$756.73	Dec-22 8747 FM 1960 EAST - C Dec-22 7807 BEAVER LAKE CT - I Jan-23 19923 EIGHTEENTH FAIRWAY - I Jan-23 19728 SIGHTEE FOR EST - I	\$4,441.25 \$2,716.81 \$1,202.89 \$1,562.41
Oct-18	8615 SUMMIT PINES - C 8519 REBAWOOD - C 20330 ATASCOCITA SHORES - I 20320 ATSCOCITA SHORES - C	\$756.73 \$4,589.81 \$5,149.74 \$5,654.12	Jan-23 19726 SWEET FOREST - I Jan-23 20022 ATASCA VILLAS - C Feb-23 7810 SEVENTEENTH GREEN - I Jan-23 6920 FM 1960 - C	\$1,562.41 \$2,308.08 \$2,824.72 \$12,038.40
Sep-18 Dec-18	8203 AMBER COVE - C 18918 TOWN CENTER - C	\$3,281.84 \$8,337.57	Feb-23 7722 TWELFTH FAIRWAY - C Mar-23 7819 LAKE MIST COURT - C	\$1,153.30 \$2,819.59 \$8 195.67
			Mar-23 21010 KINGS RIVER PT - I Mar-23 19627 SWEETGUM FOREST - C GRAND TOTAL	\$1,449.80 \$668,544.40

# HARRIS COUNTY MUNICIPAL UTILITY DISTRICT NO. 132 HISTORICAL MAJOR MAINTENANCE SUMMARY Expenses \$2000 and Over Jan-23

WATER PLANT #1				
REPAIR	WATER PLANT#1			
DATE	DECORIDATION	COST		
DATE	DESCRIPTION	COST		
lun-15	REPLACED MERCOID SWITCH	\$975.87		
	REPLACED AIR LINE	\$600.49		
	INSTALLED WELL LOANER MOTOR	\$1,320,23		
	REPAIRED WELL 1	\$53,468,64		
Jun-16	REPLACED 12" CHECK VALVE	\$3,424,14		
Sep-16	CLEAN GST 1	\$15,892,56		
Sep-16	REPAIRED ATS	\$4,949.32		
Aug-17	CLEANED THE GST	\$4,770.49		
Sep-17	CLEANED GST AND HPT	\$6,234.49		
Aug-17	REPLACED BP CONTACTS & WP2	\$6,923.54		
Sep-17	REPLACED WELL MOTOR	\$42,445.70		
Dec-17	CLEANED GST 1, HPT 1 AND 3	\$3,054.39		
Jun-18	CLEANED GST 2	\$5,101.70		
Aug-18	REPLACED AIR COMPRESSOR BELT	\$2,257.20		
Dec-18	REPLACED SOFT START	\$10,621.02		
Jan-19	REPAIRED WELL MOTOR	\$29,801.20		
Jan-19	REPAIRED WELL MOTOR	\$29,801.20		
Jun-19	REPLACED BLEACH PUMP	\$2,400.00		
Jul-19	INSTALLED BACKUP BLEACH PUMP	\$2,400.00		
Aug-19	REPLACED SOIL FROM BLEACH LEAK	\$2,453.95		
Oct-19	CALIBRATE PLC	\$2,878.74		
May-20	REPAIR BP 4	\$17,385.50		
	REPAIR GENERATOR EXHAUST	\$3,755.30		
	GENERATOR RENTAL	\$9,026.56		
	PRESSURE WASH AND CLEAN	\$3,244.13		
	REPAIRED THE GATE	\$3,003.00		
	REPLACED AIR LINES	\$3,410.00		
	TOTAL	\$271,599.36		

WATER PLANT #2			
REPAIR			
DATE	DESCRIPTION	COST	
lun 15	REPLACED BOOSTER PUMP 2 BREAKER	\$5.977.91	
	REPLACED WELL MOTOR	\$32,302,60	
	REPAIRED WELL METER	\$4,364.80	
	REPAIRED BOOSTER PUMP MOTOR 1	\$4,199.53	
	REPLACED GENERATOR TRANSFER SWITCH		
	REPAIRED BP MOTOR 3	\$5.696.21	
	REINSTALLED BP MOTOR 1	\$3,631.57	
	VACTORED AND CLEANED GST	\$3,995.07	
	PUCHASED CONTROL TRANSFORMER	\$4,790,72	
	REPLACED BOOSTER PUMP 3 STARTER	\$4,232,10	
	REPLACED BP MOTOR 1	\$5,992.59	
	REPAIR BP2	\$5.041.69	
	REPLACED 12" GATE VALVE	\$3,749,19	
Feb-19	PURCHASED AIR RELEASE VALVE	\$2,490,40	
Mar-19	GLEANED GST 2	\$4,950.00	
Jun-19	REPLACED BLEACH PUMP	\$2,400.00	
Jul-19	INSTALLED BACKUP BLEACH PUMP	\$2,400.00	
Feb-20	REPAIR AIR RELEASE VALVE	\$3,462,13	
Mar-20	INSTALL SURGE PROTECTION	\$2,964.07	
Mar-20	REPLACED GST LEVEL GAUGE	\$3,365,61	
Sep-21	REPLACED GATE VALVE BOLTS BP2	\$2,066,60	
	REPLACED BOOSTER PUMP 2	\$34,199.04	
	REPLACED AIR RELEASE VALVE	\$6,532.09	
	REPAIRED GENERATOR	\$2,701.60	
Jan-23	REPLACED BP ROOM TRANSFORMER	\$4,244.09	
	TOTAL	\$173,812.88	
	TOTAL	\$173,812.88	

LIFT STATION #1			
REPAIR DATE	DESCRIPTION	COST	
Apr-16	DERAGGED LIFT PUMPS	\$2,080.85	
Jul-16	CLEANED LIFT STATION	\$28,429.56	
Jun-16	PURCHASE LIFT PUMPS	\$85,987.55	
Sep-16	REPLACED BREAKERS AND OVERLOADS	\$6,292.44	
Aug-17	CLEANED LIFT STATION AFTER HURRICANE	\$9,682.83	
Sep-17	REPLACED VENT	\$2,133.56	
Oct-18	CLEANED LIFT STATION	\$5,459.65	
Oct-18	INSTALLED CONTROL PANEL EXHAUST FAN	\$2,303.94	
Nov-18	REPAIRED RAILS	\$2,661.12	
Nov-18	INSTALLED SOFT START	\$2,792,44	
	REPAIRED LIFT PUMP 2	\$17,500.57	
	REPAIRED LP 1	\$18,168,47	
	CLEANED GREASE FROM LIFT STATION	\$25,808.13	
	REMOVE RAGS FROM LP3	\$1,278.65	
	CLEANED GREASE FROM LIFT STATION	\$13,191,49	
	REPLACED LP3 CONTACTS	\$1,722.82	
	REPAIRED LP2 CHECK VALVE	\$2,761.35	
	ADDITIONAL LS CLEANING	\$6,068,09	
Apr-20	PURCHASED/INSTALLED MIXERS	\$22,241.95	
	REPAIRED LP 1	\$24,109.38	
Aug-20	INSTALLED RENTAL GENERATOR	\$10,441.80	
Nov-20	CLEANED LS	\$8,764.38	
Apr-21	GENERATOR RENTAL	\$15,552.90	
May-21	GENERATOR RENTAL	\$8,023.40	
Jun-21	GENERATOR RENTAL	\$3,285.34	
Mar-21	GENERATOR RENTAL	\$8,023.40	
Jul-21	INSTALLED NEW VFD LP 3	\$5,473.63	
Jul-21	CLEANED LS	\$9,270.77	
	GENERATOR RENTAL	\$8,023.40	
	CLEANED AND REPAIRED GUIDE RAILS	\$2,750.00	
	GENERATOR RENTAL	\$4,217.95	
	CLEANED LS	\$6,050.84	
	REPLACED CHECK VALVE 1	\$5,678.55	
	GENERATOR RENTAL	\$4,217.96	
	GENERATOR RENTAL	\$2,367.19	
	REBUILT GENERATOR	\$33,643.72	
	GENERATOR RENTAL	\$4,011.70	
	PURCHASED TRACK MATS	\$6,628.60	
	PULL AND CLEANED LP2	\$2,899.34	
	CLEANED LIFT STATION	\$8,849.39	
	PULLED AND CLEAN LIFT PUMP 2	\$3,802.49	
Feb-23	REPAIRED LP2 CHECK VALVE	\$23,884.30	
	TOTAL	\$466,535.89	

LIFT STATION #2				
REPAIR DATE	DESCRIPTION	COST		
Apr-18 REP	LACED ATS	\$5,081.63		
Jun-18 REP	LACED LP3	\$12,164.02		
Jun-18 CLE	ANED LIFT STATION	\$2,246.24		
Sep-18 REP	LACED GENERATOR	\$37,950.00		
May-19 CLE	ANED LIFT STATION	\$2,020.88		
Mar-22 REP	LACED HYDRO RANGER	\$3,583.75		
TOT	AL	\$57,441.89		

LIFT STATION #3	
REPAIR	
DATE DESCRIPTION	COST
Nov-15 REPAIRED LP1	\$5,357.65
Apr-18 REPLACED ATS	\$5,081.63
Sep-18 REPLACED GENERATOR	\$37,950.00
Jan-19 REPLACED FLOODED EQUIPMENT	\$8,500.00
TOTAL	\$56,889.28
	,

	WATER LINE REPAIRS		Mar-19 19511 SHOREVIEW - I
REPAIR DATE		COST	Mar-19 7806 BEAVER LAKE - C Jan-19 20515 RIVERSIDE PINES
	8627 PINES PLACE - C	\$4,328.75	Mar-19 8510 PINES PLACE - C Apr-19 8343 ATASCOCITA LAKE
Jun-15	21222 ATASCOCITA PLACE - I	\$2,135.64	Apr-19 KINGS PARKWAY;FM 19
	PINE ECHO;PINE SHORES - C	\$4,643.85	May-19 8303 ACAPULCO COVE
Jun-15	KINGS RIVER;ATASCOCITA SHORES - I 7803 LAKE MIST - C	\$2,467.00 \$57,350.34	
Jun-15	20422 PERRYOAK - C	\$3,480.62	Jun-19 7711 PINE CUP -C
	8203 MAGNOLIA GLEN - I	\$2,861.71	Jun-19 8019 SEVENTEENTH GR
Jun-15	20315 ARROW COVE - C	\$3,915.68	Jun-19 20007 EIGHTEENTH FAI
	PINE ECHO; PINE SHORES - I	\$3,967.68	Jun-19 8307 LAUREL LEAF - I
Jul-15	20339 ATASCOCITA SHORES - C	\$6,434.08	Jul-19 7525 FM 1960 - I
	CLEANED AND OPERATED VALVES	\$10,293.06	Jul-19 8419 PINE SHORES - C
Mar-15	8406 ATASCOCITA LAKE WAY - C	\$2,491.30	Jul-19 KINGS PARKWAY FV - C
	7903 DEATON - C	\$2,727.43	Aug-19 8742 TIMBER VIEW - C
Oct-15	7710 HURST FOREST - C	\$4,325.73	Sep-19 8603 PINES PLACE - C
	20510 SUNNY SHORES - C	\$3,199.05	Aug-19 8514 PINES PLACE - C
Oct-15	20206 ATASCOCITA LAKE	\$1,366.75	Oct-19 8026 TWEFLTH FAIRWA
	8334 BUNKER BEND - C	\$7,911.10	Oct-19 SUNNY SHORES - C
Oct-15	20543 ATASCOCITA SHORES - C	\$3,394.63	Oct-19 PINE ECHO - C
	8723 PINES PLACE - C	\$3,747.85	Oct-19 PINES PLACE - C
Oct-15	20506 ATASCOCITA SHORES - C 20310 SPOONWOOD - C	\$3,661.83 \$11,368.97	
Oct-15	8331 LAUREL LEAF - C	\$3,068.52	Dec-19 20914 ATASCOCITA POI
	6300 FM 1960 EAST	\$5,442.06	Dec-19 20123 SUNN Y SHORES
Oct-15	20319 ATASCOCITA SHORES	\$9,045.70	Jan-20 8423 ATSCOCITA LAKE
	8022 TWELFTH FAIRWAY - C	\$12,269.95	Jan-20 20415 WOODSONG - I
Oct-15	20407 SUNNY SHORES - C	\$2,556.33	Jan-20 8727 PINES PLACE - I
	19523 AUTUMN CREEK - C	\$5,227.53	Jan-20 7503 KINGS RIVER - C
	19607 AUTUMN CREEK - C	\$2,661.06	Jan-20 7702 PINEHURST SHAD
	20006 LEGEND OAK - C	\$4,049.35	Feb-20 8015 SEVENTEENTH GR
Nov-15	20339 ALLEGRO SHORES - C	\$4,935.76	Feb-20 19503 ATASCOCITA SHO
	20014 EIGHTEENTH FAIRWAY - I	\$6,256.40	Jan-20 8318 BUNKER BEND - C
Jan-16	20115 ATASCOCITA SHORES - I	\$4,903.00	Dec-19 20266 IVY POINT - C
	8007 SEVENTEENTH GREEN - I	\$2,083.81	Jan-20 8727 PINES PLACE - C
Feb-16	8602 PINE SHORES - I	\$2,102.09	Mar-20 20220 ATASCOCITA SHO
	20510 RIVERSIDE PINES - C	\$6,046.17	Mar-20 8503 PINES PLACE - c
Nov-15	8003 HURST FOREST - C 20010 EIGHTEENTH FAIRWAY - I	\$4,834.19 \$3,280.48	May-20 7811 TAMARRON COUR
Jan-16	19511 SWEETGUM FOREST - C 8014 PINE CUP - I	\$2,225.98 \$2,097.78	May-20 8707 PINES PLACE - I
Jan-16	8300 FM 1960 EAST - C	\$2,444.82	May-20 20119 ATASCOCITA SHO
	8007 SEVENTEENTH GREEN - C	\$2,936.31	May-20 20080 SUNNY SHORES
Mar-16	19619 GAMBLE OAK - C	\$3,442.58	Jul-20 20246 ATASCOCITA LAK
	20315A SUNNY SHORES - C	\$3,048.30	Aug-20 19710 SWEET FOREST
May-16	ATASCA OAKS FV - C 20323 ATASCOCITA SHORES - C	\$2,986.82 \$3,146.90	
Jun-16	20003 PINEHURST PLACE - C 8202 ARROW COVE - C	\$8,421.19 \$5,925.15	Aug-20 19298 W LAKE HOUSTO
May-16	7807 CHERRY PLACE CT - I	\$2,037.52	Aug-20 20510 PERRYOAK - C
	7815 LAKE MIST COURT - I	\$6,193.83	Sep-20 20338 ATASCOCITA SHO
Jul-16	8015 SEVENTEENTH GREEN - C	\$2,039.37	Sep-20 FM 1960
	19623 AUTUMN CREEK - C	\$7,138.91	Sep-20 20518 FOREST STREAM
Oct-16	19507 AUTUMN CREEK - C 20347 ACAPULCO COVE - C	\$2,703.02 \$3,782.50	
Oct-16	8523 PINES PLACE - C 20103 MAGNOLIA BEND - C	\$3,078.73 \$3,567.03	Oct-20 8002 TWELFTH FAIRWA
Nov-16	6725 ATASCOCITA ROAD - C	\$3,655.78	Oct-20 8300 FM 1960 - C
	8010 TWELFTH FAIRWAY - C	\$3,400.30	Oct-20 FM 1960
Nov-16	8111 PINE GREEN - C	\$2,094.02	Nov-20 8311 ATASCOCITA LAKE
	19918 SWEETGUM FOREST - C	\$2,748.21	Dec-20 20319 SPOONWOOD - I
Dec-16	6626 FM 1960 EAST - C	\$3,515.75	Jan-21 20110 ATASCOCITA LAK
	7910 SEVENTEENTH GREEN - C	\$4,720.61	Feb-21 8722 TIMBER VIEW - C
Dec-16	20331 ACAPULCO COVE - C	\$4,653.77	Mar-21 7625 FM 1960 E - I
	20342 ALLEGRO SHORES - C	\$4,723.76	Mar-21 7710 LAGO VISTA - I
Feb-17	7501 FM 1960 EAST - C	\$23,597.73	Mar-21 8215 AMBER COVE - C
	20006 LUCIA - I	\$2,046.02	Mar-21 19240 W LAKE HOUSTO
Jan-17	8319 LAUREL LEAF - C	\$4,390.59	Apr-21 7214 FM 1960
	20266 IVY POINT - C	\$2,705.39	Apr-21 FM 1960
Mar-17	20010 FAWN HOLLOW - C 8739 PINES PLACE - C	\$2,341.45 \$6,007.08 \$2,603.08	Feb-21 8019 SEVENTEENTH GR May-21 19211 W LAKE HOUSTO
May-17	19510 SUNCOVE -C 20335 ACAPULCO COVE - I	\$2,286.13	Júl-21 7711 LAGO VISTA - C
May-17	8323 LAUREL LEAF - C 7815 Magnolia Cove Ct 8735 PINES PLACE DR - C	\$3,258.79 \$2,803.37 \$3,545.23	Aug-21 6924 FM 1960 C
Jun-17	20411 Spoonwood Dr	\$2,153.64	May-21 7811 LAKE MIST - C
	REPAIRED 7 COMMERCIAL METERS	\$2,794.00	Oct-21 19300 W LAKE HOUSTO
May-17	MATERIALS FOR 16 VALVES INSTALLED INTERCONNECT VALVE	\$17,811.55 \$11,438.22	Sep-21 19911 SWEETGUM FOR Oct-21 7927 FM 1960 EAST - C
Jul-17	19611 PINE ECHO DR INSTALLED 16-INCH VALVE 7351 FM 1960	\$3,661.53 \$8,627.16	Nov-21 7811 FM 1960 EAST - C
May-17	INSTALLED 16-INCH INSTA-VALVE 72151 FM 1960 INSTALLED 2' IRR SHORT TAP AND METER	\$37,291.88 \$3,000.00	Jan-22 8306 BUNKER BEND - I
Sep-17	8323 REBAWOOD - C	\$10,216.71	Jan-22 20246 ATASCOCITA LAK
	8026 SEVENTEENTH GREEN - I	\$2,266.92	Feb-22 8323 LAUREL LEAF - I
Sep-17	7807 CHERRY PLACE CT - C	\$9,872.10	Feb-22 20246 ATASCOCITA LAK
	8619 PINES PLACE - C	\$2,353.85	Feb-22 7927 FM 1960 EAST - C
Oct-17	19611 PINE ECHO - C 8300 FM 1960 METER	\$7,316.28 \$9,362.10	Feb-22 20515 RIVERSIDE PINES
Oct-17	8610 TIMBER VIEW - C 8410 BUNKER BEND - C	\$2,079.00 \$2,578.62	
Oct-17	8030 TWELFTH FAIRWAY - C	\$3,143.95	Mar-22 6811 ATASCOCITA ROA
	20430 PERRYOAK-C	\$8,210.09	Mar-22 20010 EIGHTEENTH FAI
Dec-17	8423 REBAWOOD - C	\$4,573.32	Apr-22 7435 FM 1960 EAST
	8723 PINES PLACE - C	\$2,539.85	Mar-22 20403 WOODSONG COU
Dec-17	20419 ATASCOCITA SHORES	\$2,359.29	Apr-22 8001 FM 1960
	8010 REBAWOOD - C	\$3,666.96	Apr-22 20927 ATASCOCITA POI
	20015 LEGEND OAKS - C	\$1,313.40	Apr-22 19511 SANDY SHORE - (
	8118 PINE GREEN - C	\$3,106.23	Apr-22 20319 ATASCOCITA SHO
	8603 SUMMIT PINES - C	\$2,019.63	Apr-22 8107 REBAWOOD - C
	8726 TIMBER VIEW - C	\$2,375.25	May-22 7603 KINGS RIVER CIRL
Apr-18	8338 ATASCOCITA LAKE WAY - C 8214 SHOREGROVE - C	\$4,431.94 \$8,804.99	
	8019 REBAWOOD - C 20419 SPOONWOOD - C	\$2,935.94 \$3,145.69	
May-18	7814 TWELFTH FAIRWAY - C	\$4,227.35	Jul-22 8406 ATASCOCITA LAKE
	8014 PINE CUP - C	\$3,541.21	Aug-22 7914 TWELFTH FAIRWA
May-18	19520 PINEHURST TRAIL - C	\$6,334.31	Aug-22 8006 FM 1960 - C
	ATASCA OAKS;FM 1960-C	\$3,150.28	Sep-22 21010 KINGS RIVER PT
Jun-18	8731 PINES PLACE - C	\$3,431.57	Sep-22 19615 HURSTWOOD - C
	20007 PINESURST BEND - I	\$2,164.48	Sep-22 8009 FM 1960 - i
Apr-18	8710 FM 1960	\$4,686.21	Jun-22 6920 FM 1960 - C
	20503 ATASCOCITA SHORES - C	\$6,436.23	Jun-22 8751 FM 1960 - C
Jul-18	20019 SWEETGUM FOREST - I	\$3,458.34	Oct-22 20218 ATASCOCITA SHO
	8739 PINES PLACE - C	\$7,779.47	Oct-22 6603 ATASCOCITA ROA
Aug-18	20228 SUNNY SHORES - C	\$4,672.74	Oct-22 20014 ATASCA VILLAS -
	7806 PINE GREEN - C	\$2,125.90	Nov-22 20915 ATASCOCITA POI
Aug-18	ATASCOCITA SHORES 8306 BUNKER BEND - C	\$12,704.48 \$2,266.60	
Sep-18	20015 LEGEN OAKS - C 8222 AMBER COVE - C	\$2,579.92 \$4,297.22	Feb-23 7810 SEVENTEENTH GR
Sep-18	20327 ACAPULCO COVE - C	\$4,867.77	Jan-23 20022 ATASCA VILLAS -
	8203 AMBER COVE - C	\$3,181.84	Jan-23 6920 FM 1960 - C
Oct-18	8519 REBAWOOD - C	\$4,589.81	Feb-23 7722 TWELFTH FAIRWA
	20330 ATASCOCITA SHORES - I	\$5,149.74	Mar-23 7819 LAKE MIST COURT
Oct-18	20320 ATSCOCITA SHORES - C	\$5,654.12	Mar-23 21010 KINGS RIVER PT
	TOTAL	\$659,898.93	TOTAL

\$2,347.5s \$3,399.42 \$2,197.77 \$2,922.66 \$4,484.37 \$2,795.26 \$1,363.14 \$1,211.00 \$3,023.69 \$2,331.00 \$3,023.69 \$2,893.00 \$1,0641.36 \$1,173.80 \$1,173.80 \$1,17 ES-C : KE WAY - I 1960 E - I KE WAY - C ER TESTING GREEN - C AIRWAY - I c AY - C - C DINT - C S - C E WAY - C DOW - C GREEN - C HORES - I C HORES - C RT - C REST - C HORES - I S - C AKE - C F - I NES - C ES - C VAY - C HORES - C M - C I REST - C GREEN - C 'AY - I KE - I . KE - I ON GREEN - C KE - I ON - C RET - C LVE I REST - C AKE - I KE - I ES-I KE-C C i - C AD - I AIRWAY - I DURT - I DINT - I - C HORE - C RLE - I 'AY - C ND - I KE WAY - C 'AY - I HORE - I AD - C I - C DINT - I IAY - I C T - I GREEN - I i - C AY - C RT - C T - I \$8,195.67 \$1,373,775.89

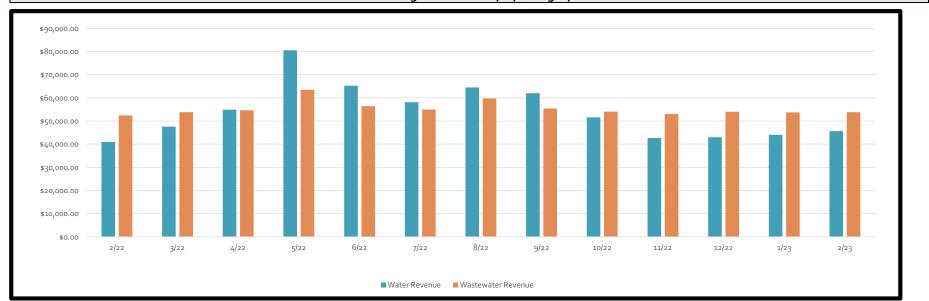
	SEWER LINE REPAIRS	
REPAIR DATE	ADDRESS	COST
Apr-15 19703 FAII	RWAY ISLAND - C	\$2,860.0
Jun-15 20019 SW	EETGUM FOREST - C	\$4,083.2
Jun-15 7803 LAKE	MIST - C	\$3,085.0
Oct-15 GOLF COL	JRSE STORM LINE	\$9,459,6
Nov-15 20314 ALL	EGRO SHORES - C	\$5,720.3
Nov-15 20511 PEF	RRYOAK - C	\$3,025.0
Oct-15 8307 REB/	AWOOD - C	\$8,307.7
Nov-15 8218 AMB	ER COVE - I	\$2,731.4
Dec-15 20014 EIG	HTEENTH FAIRWAY - C	\$37,580.5
Nov-15 20014 EIG	HTEENTH FAIRWAY - C	\$3,200.8
Jun-16 LIFT STAT	ION 1	\$2,453.9
Jun-16 PURCHAS	ED 18" CHECK VALVE	\$14,522.3
Jun-16 8307 REB/	AWOOD - I	\$3,090.5
Jul-16 7907 PINE	GREEN - I	\$2,223.1
Jul-16 GIS Survey	/	\$5,780.0
Aug-16 GIS Survey	/	\$7,760.0
Sep-16 GIS Survey		\$2,760.0
Jan-17 8314 BUNI		\$3,502.4
Jan-17 20303 SPC		\$2,626.8
Feb-17 19706 FAII		\$4,876.6
Mar-17 20303 SPC		\$2,531.2
Feb-17 8314 BUNI		\$2,750.0
	SCOCITA SHORES - C	\$2,750.0
May-17 20303 SPC		\$2,026.2
Aug-17 21219 KIN		\$6,100.0
Aug-17 21219 KIN		\$4,535.5
Dec-17 8318 BUNI		\$38,222.1
May-18 8731 PINE		\$9,578.1
Aug-18 8743 PINE		\$5,679.0
Jan-19 SUNNY SH		\$7,579.1
May-19 21219 KIN		\$8,863.2
	IORES;COUNTRY CLUB	\$59,876.3
Jun-19 COUNTRY	CLUB	\$6,291.9
Aug-18 TWELFTH	FAIRWAY;FAIRWAY ISLAND	\$4,988.5
	AREA - TV STORM LINES	\$3,834.3
	S PLACE - SEWER MAIN	\$68,934.4
Nov-19 7927 FM 1		\$4,380.7
Oct-20 8338 BUNI		\$2,735.1
Dec-20 8006 FM 1		\$3,698.9
Jan-21 8415 PINE		\$4,245.4
Jan-21 20402 PEF		\$4,371.3
Mar-21 8730 TIMB		\$3,310.6
Mar-21 7625 FM 1		\$14,305.9
Feb-22 7903 PINE Dec-22 19903 SW	EETGUM FOREST - I	\$7,069.2 \$2,458.7
TOTAL		\$410,766.1



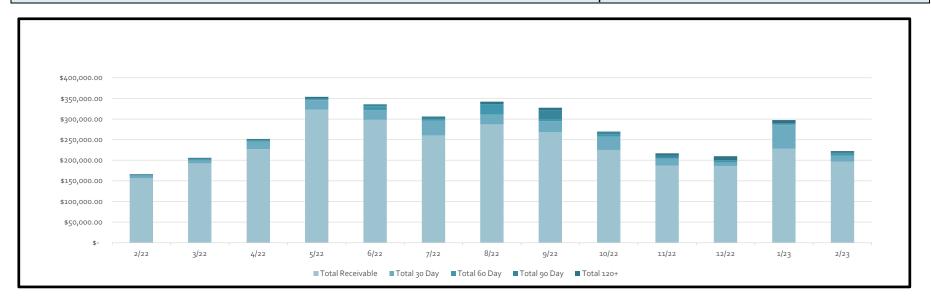
# **Billing Summary**

Description	Mar-22	2	Mar-23
Number of Accounts Billed	1946	ò	1937
Avg Water Use for Accounts Billed in gallon	9,732		12,438
Total Billed	\$ 166,932	\$	193,640
Total Aged Receivables	\$ (10,771	\$	3,257
Total Receivables	\$ 156 <b>,</b> 161	\$	196 <b>,</b> 897

# 12 Billing Month History by Category



# 12 Month Accounts Receivable and Collections Report



Date	Total Receivable	Total 30 Day	Total 6o Day	Total 90 Day	Total 120+
2/22	\$ 156,160.62	\$ 6,017.91	\$ 1,750.41	\$ 1,084.32	\$ 1,536.14
3/22	\$ 192,473.63	\$ 7,205.33	\$ 3,305.18	\$ 1,000.62	\$ 2,072.28
4/22	\$ 226,969.93	\$ 17,952.56	\$ 2,588.04	\$ 2,089.32	\$ 2,296.91
5/22	\$ 323,344.07	\$ 22,216.59	\$ 2,849.37	\$ 1,600.40	\$ 3,740.43
6/22	\$ 298,018.91	\$ 23,393.81	\$ 9,693.69	\$ 1,869.64	\$ 2,623.96
7/22	\$ 260,407.34	\$ 36,144.76	\$ 3,347.07	\$ 3,858.11	\$ 2,373.06
8/22	\$ 287,224.72	\$ 24,032.20	\$ 23,078.89	\$ 2,203.78	\$ 5,816.61
9/22	\$ 268,345.93	\$ 26,421.06	\$ 4,508.82	\$ 22,174.29	\$ 5,874.63
10/22	\$ 225,099.36	\$ 31,981.64	\$ 6,400.34	\$ 3,300.67	\$ 2,873.28
11/22	\$ 187,223.92	\$ 16,911.93	\$ 2,773.61	\$ 4,376.50	\$ 5,614.98
12/22	\$ 185,781.42	\$ 8,748.44	\$ 3,902.71	\$ 2,066.32	\$ 9,241.00
1/23	\$ 228,566.13	\$ 56,198.94	\$ 2,577.93	\$ 2,466.82	\$ 7,900.50
2/23	\$ 196,896.87	\$ 14,421.94	\$ 4,922.00	\$ 1,603.17	\$ 4,485.52

52 <b>,</b> 656.20	3/29/2023
170	3/6/2023
49 16	3/21/2023 3/27/2023
	49



#### Water Production and Quality

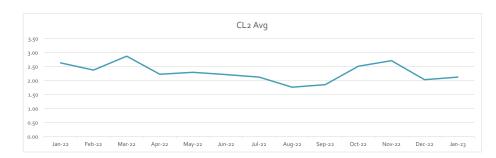
#### Water Quality Report - Disinfection Monitoring

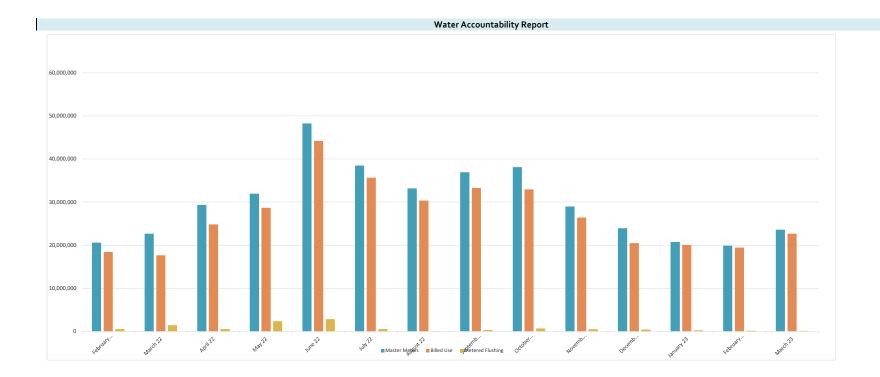
Current Annual Avg

2.28

CL2 Avg Date Jan-22 2.63 2.37 Feb-22 Mar-22 Apr-22 2.22 May-22 2.29 Jun-22 2.21 Jul-22 2.12 Aug-22 1.76 Sep-22 1.85 Oct-22 2.51 Nov-22 Dec-22 2.71

Jan-23





#### Water Accountability Report Historical

Jun-22 6/28/22 1950 46,051,000 48,228,000 44,177,000 4,051,000 8.40% 2,817,000 1,216,000 97% 18,000					Water Accountability Report Historical									
$\begin{array}{c ccccccccccccccccccccccccccccccccccc$	Month	Read Date	Number of Connections		Master Meters	Billed Use	Meters -	Billed Use / Billed	Metered Flushing	Gal.s Loss (-)	Accounted For %			
$\begin{array}{cccccccccccccccccccccccccccccccccccc$	Feb-22	2/24/22	1948	20,956,000	20,571,000	18,438,000	2,133,000	10.37%	546,500	592,000	97%	994,500		
$ \begin{array}{c ccccccccccccccccccccccccccccccccccc$	Mar-22	3/25/22	1949	26,148,000	22,649,000	17,654,000	4,995,000	22.05%	1,406,750	1,733,200	92%	1,855,050		
$ \begin{array}{cccccccccccccccccccccccccccccccccccc$	Apr-22	4/26/22	1950	29,282,000	29,342,000	24,799,000	4,543,000	15.48%	540,000	3,349,500	89%	653,500		
$ \begin{array}{c ccccccccccccccccccccccccccccccccccc$	May-22	5/26/22	1950	35,163,000	31,947,000	28,667,000	3,280,000	10.27%	2,349,000	829,000	97%	102,000 *		
$ \begin{array}{c ccccccccccccccccccccccccccccccccccc$	Jun-22	6/28/22	1950	46,051,000	48,228,000	44,177,000	4,051,000	8.40%	2,817,000	1,216,000	97%	18,000		
$ \begin{array}{c ccccccccccccccccccccccccccccccccccc$	Jul-22	7/27/22	1950	43,068,000	38,476,000	35,668,000	2,808,000	7.30%	549,000	(129,500)	100%	2,388,500 *		
$ \begin{array}{c ccccccccccccccccccccccccccccccccccc$	Aug-22	8/24/22	1951	35,237,000	33,154,000	30,345,000	2,809,000	8.47%	46,500	2,529,500	92%	233,000		
$ \begin{array}{c ccccccccccccccccccccccccccccccccccc$	Sep-22	9/27/22	1953	36,320,000	36,928,000	33,285,000	3,643,000	9.87%	324,000	3,316,750	91%	2,250		
$ \begin{array}{c ccccccccccccccccccccccccccccccccccc$	Oct-22	10/27/22	1952	38,346,000	38,117,000	32,933,000	5,184,000	13.60%	670,500	2,113,500	94%	2,400,000		
Jan-23         1/27/23         1951         23,085,000         20,732,000         20,045,000         687,000         3:31%         249,500         363,500         98%         74,000           Feb-23         2/24/23         1952         21,263,000         19,872,000         19,438,000         434,000         2.18%         152,500         (526,500)         103%         808,000	Nov-22	11/30/22	1952	25,683,000	28,984,000	26,405,000	2,579,000	8.90%	493,000	2,086,000	93%	0		
Feb-23 2/24/23 1952 21,263,000 19,872,000 19,438,000 434,000 2.18% 152,500 (526,500) 103% 808,000	Dec-22	12/29/22	1951	26,223,000	23,941,000	20,454,000	3,487,000	14.56%	436,500	2,426,500	90%	624,000		
5 5	Jan-23	1/27/23	1951	23,085,000	20,732,000	20,045,000	687,000	3.31%	249,500	363,500	98%			
Mar-23   3/23/23   1953   27,800,000   23,570,000   22,650,000   920,000   3,90%   127,700   792,300   97%   0	Feb-23	2/24/23	1952	21,263,000	19,872,000	19,438,000	434,000	2.18%	152,500	(526,500)	103%	808,000		
	Mar-23	3/23/23	1953	27,800,000	23,570,000	22,650,000	920,000	3.90%	127,700	792,300	97%	0		

\*Added 479,000 to billed for 132-01993-00

\*Sold 60,000 gals to HC151 on 07/17/2022

#### HC 132 Pymts for 1/1/22 - 1/31/22

Web - CC 245	CC ACH	CC Instapay 45	IVR - CC 36	Web - Eck 80	Instapay - Eck 5	Bank ACH 476	IVR - Eck	Uscan 344	Ureceivable 354		
				HC 13	2 Pymts for 2/3	./22 - 2/28/22	Total Pa	yments	179		
Web - CC	CC ACH	CC Instapay	IVR - CC	Web - Eck	Instapay - Eck	Bank ACH	IVR - Eck	Uscan	Ureceivable		
236	164	28	34	79	10	482	51	372	350		
				HC 13	2 Pymts for 3/1	./22 - 3/31/22	Total Pa	yments	180		
Web - CC 239	CC ACH	CC Instapay 39	IVR - CC	Web - Eck 89	Instapay - Eck	Bank ACH 483	IVR - Eck 49	Uscan 393	Ureceivable		
	Total Payments 1853 HC 132 Pymts for 4/1/22 - 4/30/22										
Web - CC 225	161	CC Instapay	IVR - CC	Web - Eck 88	Instapay - Eck 6	Bank ACH 484	IVR - Eck 48	Uscan 349	Ureceivable 343		
					2 Pymts for 5/1		Total Pa		176		
Web - CC	CC ACH	CC Instapay	IVR - CC	Web - Eck	Instapay - Eck	Bank ACH	IVR - Eck	Uscan	Ureceivable		
231	164	39	26	8 <sub>5</sub>	9 9	490	49	361	342		
				HC 13	2 Pymts for 6/3	./22 - 6/30/22	Total Pa	yments	179		
Web - CC		CC Instapay	IVR - CC	1	Instapay - Eck		IVR - Eck	Uscan	Ureceivable		
252	161	44	48	107	6	492	50	333	359		
					2 Pymts for 7/1		Total Pa	yments	185		
Web - CC 280	169	CC Instapay 40	IVR - CC 35	Web - Eck	Instapay - Eck	Bank ACH 494	IVR - Eck 49	Uscan 336	Ureceivable 353		
	J		33		2 Pymts for 8/1		Total Pa		185		
Web - CC	CC ACH	CC Instapay	IVR - CC		Instapay - Eck	Bank ACH	IVR - Eck	Uscan	Ureceivable		
211	163	41	33	88	7	498	53	360	358		
	Total Payments 1812 HC 132 Pymts for g/1/22 - g/30/22										
Web - CC		CC Instapay	IVR - CC		Instapay - Eck		IVR - Eck	Uscan	Ureceivable		
237	172	42	31	89 HC 132	Pymts for 10/1	501	52 Total Pa	326 yments	342 180		
Web - CC	CC ACH	CC Instapay	IVR - CC	Web - Eck	Instapay - Eck	Bank ACH	IVR - Eck	Uscan	Ureceivable		
237	167	42	36	94	6	501	50	340	338		
				HC 132	Pymts for 11/1	/22 - 11/30/22	Total Pa	yments	18:		
Web - CC 211	166	CC Instapay	IVR - CC 35	Web - Eck 79	Instapay - Eck 7	Bank ACH	IVR - Eck	Uscan 245	Ureceivable 310		
					Pymts for 12/1	./22 - 12/31/22	Total Pa		16:		
Web - CC 270	CC ACH 166	CC Instapay 57	IVR - CC 35	Web - Eck	Instapay - Eck	Bank ACH 505	IVR - Eck	Uscan 402	Ureceivable		
				HC 132	Pymts for 01/2	1/23 - 01/31/23	Total Pa	yments	19		
Web - CC	CC ACH	CC Instapay	IVR - CC		Instapay - Eck		IVR - Eck	Uscan	Ureceivable		
245	172	42	38	86	7	501	40	315	314		
				HC 132	Pymts for 02/1	./23 - 02/28/23	Total Pa	yments	176		
Web - CC 354	179	CC Instapay 42	IVR - CC 35	Web - Eck	Instapay - Eck	Bank ACH 498	IVR - Eck	Uscan 102	Ureceivable 372		
354	1/9	42	35	100	10	490					
					Pymts for 03/		Total Pa		173		
Web - CC 266	179	CC Instapay 53	IVR - CC 36	Web - Eck	Instapay - Eck 9	Bank ACH 511	IVR - Eck 53	Uscan 93	Ureceivable 537		
CC ACH = CC Instapay = IVR - CC = Web - Eck = Instapay Eck Bank ACH = IVR - Eck = Uscan =	Customers Customer Customer Customer Customers Customers Customers Customer Customer	set up for re used the sca made a cred made a pay used the sca set up for re made a pay mailed in pa	n code on bi it card paym ment by che n code on bi ecurring draf ment by che ayment to PC	t with their of Il to make a p ient by phon- ok online Il to make a p t with their b ok by phone D Box on rem	payment with one  payment with one  pank account	heck	Total Pa	yments	182		

## HC132 - InfraSMART (Scheduled Maintenance Asset Reliability Tracker)

19 Apr 2023 05:53:56AM CST

Go Green! Think before you print.

Sched#	District	Asset ID	Asset Description	Asset Address	<b>Activity Code</b>	Activity Description	Interval	Last Comp	<b>Next Sched</b>
<u>1394</u>	HC132	HC132-LS1	Harris County MUD # 132 - Lift	8411 Fm 1960 Rd	PM3MADLR	Three Month	3-M	2/8/2023	5/1/2023
			Station # 1	E		Communication & Alarm			
						Svstem PM (Electrical)			
<u>4673</u>	HC132	HC132-LS1	Harris County MUD # 132 - Lift	8411 Fm 1960 Rd	MTXCCCOM	Cellular Communications	1-M	3/14/2023	5/1/2023
			Station # 1	E		Monthly Service Fee			
<u>7057</u>	HC132	HC132-LS1	Harris County MUD # 132 - Lift	8411 Fm 1960 Rd	PMLSCLEAN	Lift Station Cleanup	1-M	12/20/2022	5/1/2023
			Station # 1	E					
<u>7308</u>	HC132	HC132-LS1	Harris County MUD # 132 - Lift	8411 Fm 1960 Rd	PM1MGENLD	One Month Generator	1-M	4/4/2023	5/1/2023
			Station # 1	E		Load Test PM			
						(Mechanical) must verify			
1395	HC132	HC132-LS2	Harris County MUD # 132 - Lift	7603 Kings River	PM3MADLR	Three Month	3-M	2/13/2023	5/1/2023
			Station # 2	Pt		Communication & Alarm			
						System PM (Electrical)			
<u>7309</u>	HC132	HC132-LS2	Harris County MUD # 132 - Lift	7603 Kings River	PM1MGENLD	One Month Generator	1-M	4/4/2023	5/1/2023
			Station # 2	Pt		Load Test PM			
						(Mechanical) must verify			
1396	HC132	HC132-LS3	Harris County MUD # 132 - Lift	21310 Atascocita	PM3MADLR	Three Month	3-M	2/13/2023	5/1/2023
			Station # 3	Point Dr		Communication & Alarm			
						System PM (Electrical)			
<u>7310</u>	HC132	HC132-LS3	Harris County MUD # 132 - Lift	21310 Atascocita	PM1MGENLD	One Month Generator	1-M	4/4/2023	5/1/2023
			Station # 3	Point Dr		Load Test PM			
						(Mechanical) must verify			
1397	HC132	HC132-WP1	Harris County MUD # 132 -	8502 Rebawood	PM3MADLR	Three Month	3-M	2/15/2023	5/1/2023
			Water Plant # 1	Dr		Communication & Alarm			
						System PM (Electrical)			
<u>4676</u>	HC132	HC132-WP1	Harris County MUD # 132 -	8502 Rebawood	MTXCCCOM	Cellular Communications	1-M	3/14/2023	5/1/2023
			Water Plant # 1	Dr		Monthly Service Fee			
<u>7311</u>	HC132	HC132-WP1	Harris County MUD # 132 -	8502 Rebawood	PM1MGENLD	One Month Generator	1-M	4/10/2023	5/1/2023
			Water Plant # 1	Dr		Load Test PM			
						(Mechanical) must verify			
<u>1398</u>	HC132	HC132-WP2	Harris County MUD # 132 -	19441 W Lake	PM3MADLR	Three Month	3-M	2/9/2023	5/1/2023
			Water Plant # 2	Houston Pkwy		Communication & Alarm			
						System PM (Electrical)			
<u>7312</u>	HC132	HC132-WP2	Harris County MUD # 132 -		PM1MGENLD	One Month Generator	1-M	4/5/2023	5/1/2023
			Water Plant # 2	Houston Pkwy		Load Test PM	1		
						(Mechanical) must verify			
6285	HC132	HC132-LS1	Harris County MUD # 132 - Lift	8411 Fm 1960 Rd	PM6MMCKLV	Six Month Check Valve	2-M	4/5/2023	6/1/2023
			Station # 1	E		PM (Mechanical) must			
						verify work type			

Harris County Municipal Ut		ct No. 132
DISPOSITION	NUMBER OF CALLS	PERCENTAGE
Account Updates	33	19.30%
Adjustment Requests	0	0.00%
Billing Inquiries/Disputes	59	34.50%
Board Related Questions	2	1.17%
Call Back no Answer	2	1.17%
Cancel Service	6	3.51%
Delinquency	22	12.87%
Other Dept	1	0.58%
Payment	5	2.92%
Payment Plan	1	0.58%
Portal Assistance	1	0.58%
Service Problem	4	2.34%
Smart Meter Inquiries	0	0.00%
Start Service	28	16.37%
TAP	0	0.00%
Trash Inquiry	0	0.00%
Vacant lock0off/Vacant with Usage	0	0.00%
Water Quality Concern	3	1.75%
Work Order	4	2.34%
TOTAL	171	100.00%

Sample	PWSID	PWS Name	Sample Site	County	Collection	Collection	Collector	Analysis	System	Sample	Source	Chlorine	Total	E. coli
ID	PWSID	PWS Name	Sample Site	County	Date	Time	Collector	Time	Type	Туре	Source	mg/L	Coliform	E. COII
3230297	1010616	HC MUD 132	7722 Twelth Fairway	Harris	03/02/23	12:46	RD	19:00	Public	Distribution	Well	1.91	not found	not found
3230298	1010616	HC MUD 132	20327 Sunny Shore	Harris	03/02/23	12:53	RD	19:00	Public	Distribution	Well	1.43	not found	not found
3230299	1010616	HC MUD 132	20335 Atascocita Shores	Harris	03/02/23	13:00	RD	19:00	Public	Distribution	Well	2.40	not found	not found
3230300	1010616	HC MUD 132	8338 Bunker Bend	Harris	03/02/23	13:07	RD	19:00	Public	Distribution	Well	1.93	not found	not found
3230301	1010616	HC MUD 132	8702 Summit Pines	Harris	03/02/23	13:15	RD	19:00	Public	Distribution	Well	2.03	not found	not found
3232535	1010616	HC MUD 132	7722 Twelth Fairway	Harris	03/16/23	10:58	RD	18:50	Public	Distribution	Well	2.50	not found	not found
3232536	1010616	HC MUD 132	Woods on Fairway 16	Harris	03/16/23	11:05	RD	18:50	Public	Distribution	Well	2.40	not found	not found
3232537	1010616	HC MUD 132	19603 Gamble Oak	Harris	03/16/23	11:13	RD	18:50	Public	Distribution	Well	2.30	not found	not found
3232538	1010616	HC MUD 132	19619 Autumn Creek	Harris	03/16/23	11:21	RD	18:50	Public	Distribution	Well	2.40	not found	not found
3232548	1010616	HC MUD 132	7068 FM 1960 24 Fitness	Harris	03/16/23	12:41	RD	18:50	Public	Distribution	Well	2.18	not found	not found

#### HCMUD 132 WATERLINE REPLACEMENT PHASE 3 -CONSTRUCTION SCHEDULE/PROGRESS REPORT PROJECT START PROJECT END **PROJECT LINEAR FT** DURATION DATE DATE 1/23/2023 10/20/2023 270 DAYS 20,455 +/-FITTINGS, TESTING/BAC CLEAN **VALVES &** TOTAL LINEAR FEET PERCENTAGE SAMPLING UP/LANDSCAPE DESCRIPTION **Dates HYDRANTS** LINEAR FEET INSTALLED COMPLETE DONE COMPLETE INSTALLED Jan 23-April **SECTION 1** Crew 1- Excavating, Boring & Installing the 12" WL at 12th Fairway Lane 760 760 NO Valve NO Crew 2- Crossing Casing under 12th Fairway Lane. Prep & Stake at 12th Fairway Lane 680 680 NO NO Crew 1- Excavating, Boring & Installing the 12" WL at Pinehurst Trail Drive Valve Crew 2- Crossing Casing under Pinehurst Trail Drive Prep & Stake at Sweet Forest Lane Crew 1- Excavating, Boring & Installing the 6" WL at Sandy Shore Lane 88 88 NO Valve NO Crew 2- Crossing Casing under Sandy Shore Lane Crew 1- Excavating, Boring & Installing the 6" WL at Sweetgum Forest Dr. 70 70 NO Fire Hydrani NO Crew 2- Crossing Casing under SweetGum Forest Dr. 138 Crew 1- Excavating, Boring & Installing the 4" WL at Sandy Shore Lane 138 NO Fire Hydrant NO Crew 2- Crossing Casing under Sandy Shore Lane NO Crew 1- Excavating, Boring & Installing the 4" WL at Sweetgum Forest Dr. 188 188 NO Crew 2- Crossing Casing under Sweetgum Forest Dr. **SECTION 1 TOTALS** 1,924 1,924 NO NO 70% **SECTION 2** Jan 23 April 20 280 280 NO NO Crew 1- Excavating, Boring & Installing the 8" WL at Sweetgum Forest Dr. Valve Crew 2- Crossing Casing under Sweetgum Forest Dr. Crew 1- Excavating, Boring & Installing the 8" WL at Hurst Wood Drive 374 374 NO NO Valve Crew 2- Crossing Casing under Hurst Wood Dr. Crew 1- Excavating, Boring & Installing the 6" WL at Hurst Wood Dr. 88 88 NO Valve NO Crew 2- Crossing Casing under Hurst Wood Dr. NO Crew 1- Excavating, Boring & Installing the 6" WL at Sweetgum Forest Dr. 210 210 NO Valve Crew 2- Crossing Casing under SweetGum Forest Dr. 320 NO Crew 1- Excavating, Boring & Installing the 4" WL Sweetgum Forest Ct. 320 Valve NO Crew 2- Crossing Casing under Sweetgum Forest Ct. **SECTION 2 TOTALS** 1,272 1,272 NO NO 70%

SECTION 3	April 24-May 19								
Crew 1- Excavating, Boring & Installing the 8" WL at Hurst Forest Dr									
Crew 2- Crossing Casing under									
Crew 1- Excavating, Boring & Installing the 8" WL at Pine Green Lane				A CENTRAL S		NEW TOTAL			
Crew 2- Crossing Casing under Pine Green Lane			WEST OF	The state of the s					A 247 2 3
Crew 1- Excavating, Boring & Installing the 6" WL at Pine Cup Dr.		Principal Cap-					H MUSEUM CANAL	Partie Televis	
Crew 2- Crossing Casing under Pine Cup Dr.									
Crew 1- Excavating, Boring & Installing the 4" WL at Pine Cup Cir.									N. A. C. S. C.
Crew 2- Crossing Casing under Pine Cup Cir.							i varana a		
Crew 1- Excavating, Boring & Installing the 6" WL at Pinehurst Trail Cir.		The Ave					THE RESERVE OF THE PERSON OF T	1 0 0 0 1 1 1 1 1 1 1 1 1 1 1 1 1 1 1 1	
Crew 2- Crossing Casing under Pinehurst Trail Cir.									
Crew 1- Excavating, Boring & Installing the 4" WL at Pinehurst Trail Cir.								Maria de la composición della	
Crew 2- Crossing Casing under Pinehurst Trail Cir.									
CIEW 2 Clossing casing ander i mendist trail cir.									
SECTION 4	May 22-June 16								
Crew 1- Excavating, Boring & Installing the 8" WL at Sweet Forest Lane			No.						
Crew 2- Crossing Casing under Sweet Forest Lane									
Crew 1- Excavating, Boring & Installing the 8" WL at Hurst Forest Lane			and the same					La Training	
Crew 2- Crossing Casing under Hurst Forest Lane		n - 5, 10, 11, 11							
SECTION 5 & 6 TBD									
Crew 1- Excavating, Boring & Installing the 8" WL at 12th Fairway Lane				e e	(a) (a)		and the same and	10-19-54	
Crew 2- Crossing Casing under 12th Fairway Lane.									
Crew 1- Excavating, Boring & Installing the 8" WL at 17th Green Drive		21 1 2 1 1 1 1 1 1 1 1 1 1 1 1 1 1 1 1							
Crew 2- Crossing Casing under 17th Green Drive									
Crew 1- Excavating, Boring & Installing the 8" WL at 18th Fairway Drive									
Crew 2- Crossing Casing under 18th Fairway Drive									
Crew 1- Excavating, Boring & Installing the 8" WL at Golf Villas Dr.									
Crew 2- Crossing Casing under Golf Villas Dr.									
Crew 1- Excavating, Boring & Installing the 8" WL at Sweet Forest Lane									
Crew 2- Crossing Casing under Sweet Forest Lane									
Crew 1- Excavating, Boring & Installing the 6" WL at Pine Cup Cir.									
Crew 2- Crossing Casing under Pine Cup Cir.									
Crew 1- Excavating, Boring & Installing the 6" WL at Cherry Place Ct.									
Crew 2- Crossing Casing under Cherry Place Ct.									
Crew 1- Excavating, Boring & Installing the 6" WL at Atasca Villas Dr.									
Crew 2- Crossing Casing under Atasca Villas Dr.						Harris Stranger			
Crew 1- Excavating, Boring & Installing the 6" WL at Deaton Dr.									
Crew 2- Crossing Casing under Deaton Dr.									
Crew 1- Excavating, Boring & Installing the 4" WL at Cherry Place Ct.					WH.				
Crew 2- Crossing Casing under Cherry Place Ct.				3 元 Jan 14 5 18 6 12 月		Sept all the sept of the sept			H SALES COM

*** RESTORATION, PRESSURE TESTING AND BACT SAMPLES WILL BE DONE ACCORDINGLY ***					
*** PLEASE NOTE WE AVERAGE 100'-300' EVERY 3 DAYS INCLUDINING ALL MISC. FITTINGS ***					
*** DATES DO NOT INCLUDE RAIN DAYS OR UNFORESEEN DELAYS LOCATING EXISTING WATERLINE AND SERVICES***					
				_	



# **ENGINEER'S REPORT**

**Date:** April 20, 2023

**To:** Harris County MUD No. 132 Board of Directors

From: Nicholas N. Bailey, P.E.

BGE, Inc.

10. Approve Engineer's Report:

a. Annual Tank Evaluations: Update

Tank	Next	Age/Last	Comments
	Evaluation	Recoat	
WP2 welded GST	Mar-23	2011/2022	2022: Full rehab completed in early 2022.
WP1 HPT1	Aug-23	1997/2018	2022: Exterior only. Good overall condition.
WP1 HPT3	Aug-23	2010/2018	2022: Exterior only. Good overall condition.
WP1 bolted GST	Aug-23	1996/2018	2022: Exterior and interior. Fair overall condition.
			No corrective action recommended at this time.
WP2 HPT1	Oct-23	2014	2022: Exterior only. Fair overall condition. No
			corrective action recommended at this time.
WP1 HPT2	Mar-23	1998/2022	2022: Full rehab completed in early 2022.
WP2 bolted GST	Oct-23	1994/Unknown	2022: Overall fair exterior condition with mild
			corrosion present. Exterior inspection only.
WP1 welded GST	Sept-23	2010	2022: Exterior and interior. Fair overall condition.
			No corrective action recommended at this time.
WP2 HPT2	May-23	2019	2022: Exterior only. Good overall condition.

We have begun the 2023 tank inspections and will have reports at upcoming meetings.

Engineer's Report Harris County MUD No. 132 April 20, 2023 Page 2 of 4

## b. Capital Improvement Projects:

# i. Waterline Replacement, Phase 3: ACTION ITEM

The contractor, G&A Boring Direccional, LLC, Inc, continues pipe installation on the project. We are presenting and recommending approval of Pay Estimate No. 3 in the amount of \$112,275.00 (copy attached).

The scope of Phase 3 includes Pinehurst of Atascocita Section 1, Pinehurst of Atascocita Section 9, and Golf Villas of Atascocita (Pinehurst of Atascocita Section 3, Reserve A). We revised the construction plans to remove the two waterline interconnect tie-ins with HCMUD151 in Pinehurst of Atascocita Section 1 as discussed previously.

# ii. Waterline Replacement, Phase 4: Update

We are addressing agency review comments on the Phase 4 waterline replacement project in anticipation of resubmittal for final approvals. Phase 4 will fill in the remaining areas between the first three phases and will have a similar quantity of waterline replacement as Phase 3.

The scope of Phase 4 includes Pinehurst of Atascocita Section 7, Pinehurst of Atascocita Section 11, Atascocita Shores Section 3, and Atascocita Shores Section 5.

# iii. Lift Station No. 1 Site Improvements: Update

The contractor, C3 Constructors, LLC, is substantially complete with the project. We are still in discussions with the contractor and reviewing options regarding the color of the new brick compared to existing brick. Last month, a proposal in the amount of \$9,960 from a different contractor was discussed regarding staining of the new brick.

# iv. Drainage Channel Improvements near Apartments: Update

We will evaluate options for improving drainage in the areas of the channel downstream of the Point Hole 2 culvert crossing, including possible replacement of the culverts through the apartments and desilting the channel upstream of the apartments.

Engineer's Report Harris County MUD No. 132 April 20, 2023 Page 3 of 4

# v. Pine Green Lane Sanitary Sewer Replacement: ACTION ITEM

The Notice to Proceed was issued to the contractor, Bull-G Construction, LLC, on January 23. They are finishing work on the project this week and still need to replace damaged fence and clean up the site. We do not yet have a pay estimate to present for approval. We are presenting and recommending approval of an invoice in the amount of \$2,201.25 to Ninyo & Moore for construction materials testing services (copy attached).

The purpose of the project is to address multiple sags in the back-of-lot sanitary sewer line, which over time are causing clogs. The design includes a new, deeper sanitary sewer line in this area that can be installed via trenchless construction, with relatively minor impact on the surface.

# Additional Drainage Areas: Update

Below is our list of areas of potential drainage improvements:

- 1. Drainage Channel Outfall to Atascocita Shores We provided the exhibit with additional survey topo shots of the drainage channel to Eric Heppen of Harris County Precinct 3, and we continue to request additional feedback. The goal is to continue the dialogue regarding a possible partnership on improvements to the drainage channel.
- c. Atascocita Joint Operations Board: Update

The board met on Tuesday. The WWTP rehabilitation project is underway, and the new sluice gates are scheduled for delivery in June.

d. Development Plan Reviews: Update

We received and reviewed plans for a proposed buildout for a D1 Sports in the Atascocita Plaza Shopping Center at 7040-B FM1960 E.

e. Review and Authorize Capacity Commitments: No Update

Engineer's Report Harris County MUD No. 132 April 20, 2023 Page 4 of 4

# **ACTION ITEMS:**

- 1. Approve Pay Estimate No. 3 for Waterline Replacement, Phase 3.
- 2. Review and consider approval of proposal to stain bricks at Lift Station No. 1.
- 3. Approve Invoice to Ninyo & Moore for Pine Green Lane Sanitary Sewer Replacement.



April 12, 2023

Harris County MUD No. 132 c/o Myrtle Cruz Inc 3401 Louisiana Street, Suite 400 Houston, Texas 77002

Attention: Karrie Kay

Re: Pay Estimate No. 3
Harris County MUD 132
Waterline Replacement Phase 3
BGE Job No. 8552-00

Dear Ms. Kay:

Enclosed herewith is Pay Estimate No. 3 from G&A Boring Direccional, LLC for work performed on the referenced project for the period indicated. I have reviewed the quantities completed and submitted for payment, and recommend that this estimate be processed for payment. The enclosed estimate is for your further handling and processing.

Should you have any questions regarding this pay estimate, please contact me at 281-558-8700.

Sincerely,

Gary L. Goessler, PE Project Manager, Construction Management TBPE Registration No. F-1046

cc: Guadalupe Gonzalez – G&A Boring Direccional, LLC
Kathleen Ellison – Norton Rose Fulbright US LLP
Jane Maher – Norton Rose Fulbright US LLP
Nick Bailey, PE – BGE
Kyle Adams, PE – BGE

# Waterline Replacement Phase 3

Harris County MUD No. 132	c/o Myrtle Cruz Inc	3401 Louisiana Street, Suite 400	Houston, Texas 77002
Owner:			

Houston, Texas 77002	xas 7	7002	
Attention: Karrie Kay	Кап	e Kay	
Pay Estimate No.	3		
Original Contract Amount: \$ 2,421,293.15	€9	2,421,293.15	
Change Orders:	€9	3.5	
Current Contract Amount: \$		2,421,293.15	
Completed to Date:	69	401,582.61	

40,158.26

10%

Retainage

Balance:

361,424.35

249,149.35

Less Previous Payments:

112,275.00

Current Payment Due:

8552-00	03/01/23 - 03/31/23	January 23, 2023	January 24, 2023	270 Calendar Days	67 Calendar Days	0 Calendar Days	203 Calendar Days
BGE Job No.	Estimate Period:	Contract Date:	Notice to Proceed:	Contract Time:	Time Charged:	Approved Extensions:	Time Remaining:

Attention: Guadalupe Gonzalez

G&A Boring Direccional, LLC

Contractor:

Houston, Texas 77093 10414 Peach Street

Recommended for Approval:

Gary L. Goessler, PE

Project Manager, Construction Management TBPE Registration No. F-1046

GandA Boring Direccional, LLC

Item	Description	Contract Unit Quantity	Unit Price	Amount		Completed This Period	Amount This Period	Previous Period	Previous Amount	Total Completed	Total
3	<u>U</u> NIT A: BASE BID ITEMS										
←:	Mobilization; Demobilization; Bonds; Insurance	1.00 LS	\$ 114,390.15	ь	114,390.15	0.00	191	0.75 \$	85,792.61	0.75 \$	85,792.61
2	Furnish, Install and Maintain Traffic Control Devices and appurtenances, in accordance with the Texas Manual on Uniform Traffic Control Devices (Latest Edition)	1.00 LS	\$ 5,000.00	<b>↔</b>	5,000.00	0,25 \$	1,250.00	0.00 \$	Ĭ	0.25 \$	1,250.00
က်	Site Restoration Including Replacement of Traffic Signs, Irrigation Systems, Remove and Replace Fence, etc.	1.00 LS	\$ 12,000.00	€9	12,000.00	0.25 \$	3,000.00	0.00 \$	ukš	0.25 \$	3,000.00
4,	C900-DR18 (class 235) Restrained Joint P.V.C. Water Line (all depths), Trenchless Installation, (including, bends, wyes, crosses, plugs and clamps, reducers and tees):										
	a, 4" Pipe	1,058.00 LF	30.00	€9	31,740.00	320.00 \$	9,600.00	0.00 \$	18.	320.00 \$	00'009'6
	b. 6" Pipe	3,296,00 LF	38.00	69	125,248.00	0.00	£3	210.00 \$	7,980.00	210.00 \$	7,980.00
	c. 8" Pipe	10,740.00 LF	\$ 65.00	69	698,100.00	374.00 \$	24,310.00	280.00 \$	18,200.00	654.00 \$	42,510.00
	d. 12" Pipe	5,361.00 LF	\$ 95.00	↔	509,295,00	364.00 \$	34,580.00	1,440.00 \$	136,800.00	1,804.00 \$	171,380.00
	e. 16" Steel Casing (not including pipe)	322.00 LF	\$ 160.00	₩	51,520.00	0.00	*	45.00 \$	7,200.00	45.00 \$	7,200.00
	f. 18" Steel Casing (not including pipe)	862,00 LF	\$ 180.00	€9	155,160.00	123.00 \$	22,140.00	39.00 \$	7,020.00	162.00 \$	29,160.00
	g. 20" Steel Casing (not including pipe)	554.00 LF	\$ 210.00	49	116,340.00	47.00 \$	9,870,00	34.00 \$	7,140.00	81.00 \$	17,010.00
ĸ	Gate Valve and Box: a. 6" Pipe	46.00 EA	\$ 1,200.00	€9	55,200.00	1.00 \$	1,200.00	0.00	,	1.00 8	1,200.00

GandA Boring Direccional, LLC

								-				
Ite Tea	Description	Contract Quantity	ä		Unit Price	Amount	Completed This Period	Amount This Period	Previous Period	Previous Amount	Total Completed	Total
	b <sub>e</sub> 8" Pipe	27.00	₫	€9	1,800.00 \$	48,600.00	3.00 \$	5,400.00	\$ 00.00	Ж	3.00 \$	5,400.00
	c. 12" Pipe	19.00	≅	↔	2,900.00 \$	55,100.00	2.00 \$	5,800.00	1.00 \$	2,900.00	3.00 \$	8,700.00
ø.	Fire Hydrant (including cut-open leads; all depths):	37.00	₹	ь	3,800.00 \$	140,600.00	2.00 \$	7,600.00	1,00 \$	3,800.00	3.00 \$	11,400.00
7.	Cut, Plug and Abandon Existing 12" Waterline, Complete-in- Place, In Accordance with the Plans and Specifications	4.00	ā	69	\$ 00.007	2,800.00	\$ 00.0	Ř	0.00 \$	ū	0.00 \$	•
ത്	12" Wet Connection, Complete-in-Place, In Accordance with the Plans and Specifications	4.00	Æ	c <del>s</del>	2,500.00 \$	10,000.00	\$ 00.0	¥	0.00 \$	*	0.00	ě
6	Remove and Dispose of Existing Fire Hydrant	28.00	Ā	<del>69</del>	300.00	8,400.00	\$ 00.0	ß	0.00	<b>(</b> )	\$ 00"0	
10.	Cut Ex. Valve Risers to be Abandoned Below Grade and Bury	53.00	₹	<del>69</del>	300.00	15,900.00	\$ 00.0	Si .	\$ 00.0	0.6i	0.00	v
<del>Ľ</del>	2-inch Blow-Off Valve with Box, Complete-in-Place, In Accordance with the Plans and Specifications	5,00	⊴	69	1,200.00 \$	6,000.00	0.00 \$	ê	\$ 00.0	Ï	0.00	
12	Plug and Clamp Proposed 4" Waterline, Complete-in-Place, In Accordance with the Plans and Specifications	5.00	⊴	6 <del>9</del>	400.00 \$	2,000.00	\$ 00.0	ē	0.00	ř	\$ 00.0	
13	Single Short Service Replacement Incl. Reconnect To Meter, Complete-in-Place, In Accordance with the Plans and Specifications	102.00	Ճ	₩.	\$00.00	81,600.00	\$ 00.0	Ñ	0.00	Ē	D.00 \$	*/
4.	Long Service Replacement Incl. Reconnect To Meter, Complete-in-Place, In Accordance with the Plans and Specifications	118.00	≅	€9	1,200.00 \$	141,600.00	\$ 00.00 \$	(a)	0.00	ntill	<b>9</b> 00.0	•1
<del>1</del> 5.	Reconnection to Existing 1" Golf Course Meter at 8139 1/2 17th Green. Complete-in-Place, In Accordance with the Plans and Specifications	1.00	₫	<b>↔</b>	1,400.00 \$	1,400.00	\$ 00.0	E	\$ 00.0	,	D.00 \$	ĸ

GandA Boring Direccional, LLC

Item	ng Latinide No. 5 m. Description	Contract Quantity	Unit	Unit Price	Amount	Completed A	Amount This Period	Previous Period	Previous Amount	Total Completed	Total
	UNIT A: BASE BID ITEMS - SUBTOTAL			es	2,387,993.15	& -	124,750.00	€9	276,832.61	ь	401,582.61
3	UNIT B: SUPPLEMENTAL BID ITEMS										
₹	Remove, Dispose and Replace Reinforced Concrete Pavement (6-inch), with or without asphalt overaly, Incl. Cement Stabilized Subgrade (6-inch) (Minimum Bid \$70/SY)	100.00	\$ ≿S	\$ 00.07	2,000,00	\$ 00.0	Ū	\$ 00.0	E	0.00	
4	Remove, Dispose and Replace Reinforced Concrete Sidewalk (4-inch) (Minimum Bid \$60/SY)	100.00	s> ≻s	\$ 00.09	6,000.00	\$ 00.0	ř	0.00		\$ 00.0	•1
ຕໍ	12"x12" TS&V, Complete-in-Place, In Accordance with the Plans and Specifications	1.00	EA	7,500.00 \$	7,500.00	\$ 00.0	7	\$ 00.0	38	\$ 00.0	9
4,	8"x8" TS&V, Complete-in-Place, In Accordance with the Plans and Specifications	1.00	<b>∞</b>	7,000.00 \$	7,000.00	\$ 00.0	i.e	0.00 \$	34	\$ 00.0	( <b>4</b> )
rč.	Block Sodding (Minimum Bid \$5/SY )	100.00	sy \$	5.00 \$	500.00	\$ 00.0		0.00 \$		\$ 00.0	
ဖ်	Stage II Inlet Protection Barrier (Minimum Bid \$80/EA)	35.00	EA	80.00	2,800.00	0.00 \$	•17	0.00 \$	*	\$ 00.0	
7.	Extra Machine Excavation as Directed by the Engineer. Complete-in-Place, In Accordance with the Plans and Specifications (Minimum Bid \$10/CY)	100.00	\$ ≿	10.00 \$	1,000.00	\$ 00.0	303	\$ 00.0	((♥))	\$ 00°0	T.
αó	Extra Hand Excavation as Directed by the Engineer, Complete-in-Place, In Accordance with the Plans and Specifications (Minimum Bid \$15/CY)	100.00	\$ CX	15.00 \$	1,500.00	\$ 00°0	190	<del>\$</del>	E	\$ 00:0	6
	UNIT B: SUPPLEMENTAL BID ITEMS - SUBTOTAL			49	33,300.00	€7	Ş#	ь	30	vs.	(*)
	Total Contract Amount:			↔	2,421,293.15						

GandA Boring Direccional, LLC

		i	i			F -
	Total		κ.	•:	э	\$ 401,582.61
	Total Completed		69	0.00 \$	0.00 \$	சு
	Previous Amount		i)	3.41	•	\$ 276,832.61
	Previous Period		€9	\$ 00.0	\$ 00.0	₩
	Amount This Period		(6)	Ĭŧ.	÷	\$ 124,750.00
	Completed This Period		€ <del>9</del>	\$ 00.0	\$ 00.0	€9
-	Amount		ji	3	250	\$ 2,421,293.15
			69	€9	69	€7
	Unit Price					
	Unit					
	Contract Quantity					
	Description					
	Des					
	ltem		Change Order No. 1	Change Order No. 2	Change Order No. 3	Totals:



# INVOICE

Mr. Nick Bailey, PE BGE 1450 Lake Robbins Drive, Suite 310 The Woodlands, TX 77380

April 17, 2023

Project No: Invoice No: 700806010 272487

Construction Materials Testing and Observation Services Harris County MUD No. 132 Sanitary Sewer Rehabilitation 7903 Pine Green Lane Humble, Texas

Invoice for materials testing services for the above referenced project. Our services included, field services, report preparation, and project management.

Tax ID No. 33-0269828

## Professional Services through March 31, 2023

Task	01	Field Services				
			Hours	Rate	Amount	
Technic	cian					
Cad	dena, Samuel	2/28/2023	5.00	60.00	300.00	
Urb	oan, Glenn	2/28/2023	4.00	60.00	240.00	
	Totals		9.00		540.00	
	Total Labo	or				540.00
Task	04	Data Processing				
			Hours	Rate	Amount	
Geo/Er	nvironmental Assista	nt				
Der	nton, Dominique	3/3/2023	.25	55.00	13.75	
Data P	rocessor					
Sch	nuhmacher, Lauren	1/4/2023	1.00	55.00	55.00	
Sch	nuhmacher, Lauren	1/6/2023	.25	55.00	13.75	
Sch	nuhmacher, Lauren	3/8/2023	.25	55.00	13.75	
	Totals		1.75		96.25	
	Total Labo	or				96.25
Task	11	Project Coordination				
			Hours	Rate	Amount	
Principa	al Engineer/Geologis	st/Scientist				
Sur	nderwala, Jay	1/3/2023	.25	180.00	45.00	
Sur	nderwala, Jay	1/4/2023	.25	180.00	45.00	



Geotechnical &	Environmental Sciences Cons	ultants				
Project	700806010	BGE/HCMUD 132 REHAB/CMT	SANITARY S	SEWER	Invoice	272487
Su	underwala, Jay	2/28/2023	.25	180.00	45.00	
Field (	Operations Manage	r				
Ne	ekoranec, Philip	1/3/2023	2.00	105.00	210.00	
Ne	ekoranec, Philip	1/6/2023	.25	105.00	26.25	
Ne	ekoranec, Philip	2/28/2023	.50	105.00	52.50	
Ne	ekoranec, Philip	3/2/2023	1.25	105.00	131.25	
Techn	iician					
Jo	hnson, Andrew	3/1/2023	.25	60.00	15.00	
	Totals		5.00		570.00	
	Total La	bor				570.00
Task	13	Client Conference				
			Hours	Rate	Amount	
Field (	Operations Manage	r				
Ne	ekoranec, Philip	1/5/2023	2.00	105.00	210.00	
	Totals		2.00		210.00	
	Total La	bor				210.00
Task	17	Laboratory Testing				
Comp	. StrengthCement S	Stabilized Sand	4 0 Te	sts @ 80.00	320.00	
	ard Proctor Density			st @ 255.00	255.00	
	Total Un		1.0 10.	31 @ 200.00	575.00	575.00
Task	21	Reimbursables				
Field Vehic	cle Usane					
3/31/20	-		9 0 Hou	urs @ 15.00	135.00	
	ensity Gauge		3.01100	213 @ 15.00	133.00	
3/31/20			5.0 Hou	urs @ 15.00	75.00	
0,01,20	Total Un	its	0.01100	113 (0) 10.00	210.00	210.00
		TOTAL THIS IN	VOICE			\$2,201.25
Contract S	Summary					<b>+-,</b>
	_					
	sly Invoiced		\$0.00			
	This Invoice		201.25			
Total Inv	oiced oiced	\$2,	201.25			

Previously Invoiced	\$0.00
Amount This Invoice	\$2,201.25
Total Invoiced	\$2,201.25
Contract Amount	\$7,300.00
Funds Remaining	\$5,098.75
Percent Billed	30%